§153.0311 Mixed-Use Center (MC)

(a) Purpose and Intent

The purpose of the Mixed-Use Center Zone is to create a community village which is compact, multi-functional, and pedestrian-oriented. The Mixed Use Center permits a diversity of uses including residential multiple dwelling units, retail sales, offices, and commercial services. All development shall be consistent with the Carmel Valley Employment Center, Development Unit No. 2 Precise Plan.

- (b) Use Regulations
 - (1) The use regulations of Land Development Code Chapter 13, Article 1, Division 5 (Commercial Base Zones) for the CC-5-5 zone shall apply.
 - (2) Uses within the Community Village shall be subject to the minimum development shown in Table 153-03F.

Use Category	Minimum Development ⁽¹⁾
Retail and Commercial Sales	20%
Office	20%
Multiple Dwelling Units	40%
Public Space	10%

Table 153-03FMinimum Use Requirements

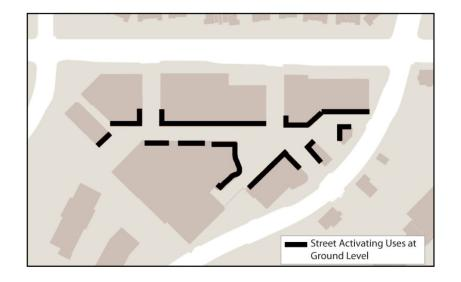
Footnote to Table 153-03F

See the Carmel Valley Employment Center Unit 2 Precise Plan for the maximum amount of development.

- (3) The primary use in the ground floor of structures adjacent to areas designated for street activating uses at ground level in Diagram 153-03A shall be limited to the following:
 - (A) Child Care Centers
 - (B) Commercial Services
 - (C) Eating and Drinking Establishments, including those that abut residentially zoned property
 - (D) Night Clubs & Bars over 5,000 square feet in size

- (E) Massage Establishments, Specialized Practice
- (F) Multiple Dwelling Units (accessory uses only)
- (G) Museums
- (H) Offices
- (I) Private Clubs, Lodges and Fraternal Organizations
- (J) Retail Sales
- (K) Sidewalk Cafes
- (L) Theaters that are outdoors or over 5,000 square feet in size
- (M) Visitor Accommodations

Diagram 153-03A STREET ACTIVATING USES



(c) Development Regulations

The development regulations of the CC-5-5 zone of Land Development Code Chapter 13, Article 1, Division 5 (Commercial Base Zones) shall apply except for the following:

- (1) Setbacks
 - (A) Del Mar Heights Road 30 feet

- (B) High Bluff Drive 30 feet
- (C) El Camino Real 30 feet, except that a maximum of 30 percent of a structure may maintain a minimum setback of 10 feet.
- (D) One Paseo Westerly Boundary 15 feet
- (2) Maximum Structure Height

Maximum structure height shall be in accordance with Diagram 153.-03B.



Diagram 153-03B Maximum Structure Height

- (d) Supplemental Development Regulations
 - (1) Density and Intensity The number of dwelling units or total gross floor area shall not exceed that set forth by the applicable zone and the applicable land use plan, and shall be based on the area of the entire zone. The dwelling units or gross floor area may be distributed without regard to the proposed lot boundaries provided

the distribution is consistent with the land use transfer provisions of the Carmel Valley Employment Center Unit 2 Precise Plan.

(2) A minimum six-foot non-contiguous sidewalk shall be provided on Del Mar Heights Road and El Camino Real.

(e) Parking

- (1) The development regulations of Land Development Code Chapter 14, Article 2, Division 5 (Parking Regulations) shall apply except the required number of parking spaces shall be determined in accordance with a shared parking study as approved by the City Manager.
- (2) Temporary parking may be permitted provided a plan addressing phasing, ingress/egress, screening, and landscaping is approved by the City Manager.
- (f) Landscape

The development regulations of Land Development Code Chapter 14, Article 2, Division 4 (Landscape Regulations) shall apply except as provided within the CVPD-MC zone.

Table 153-03G PLANTING REQUIREMENTS			
Type of Area	Planting Area Required (Percent of total area)	Plant Points Required ⁽¹⁾	
Street Yard	25%	0.05 points	
Remaining Yard	30%	0.05 points	
Plaza (includes Paseos)	15%	0.02 points	
Private Amenity Open Space	5%	0.02 points	

Footnote to Table 153-03g:

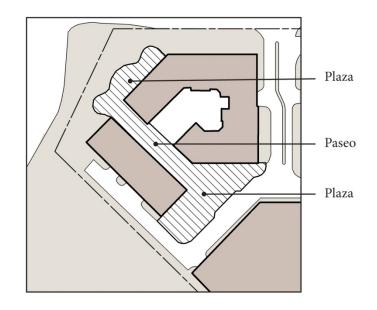
¹ Points shall be calculated based upon Table 142-04B Plant Point Schedule in Section 142.0403.

(1) Plazas and Paseos

Plaza means an outdoor area designed to be used as a public space. Plazas include one or a combination of paving, play areas, seating areas, water features, useable lawn areas, shrub beds, and plants in containers. Paseos are pedestrian ways that connect a plaza with other spaces or uses and are considered a part of the plaza for purposes of overall calculation of landscape area and point requirements for each plaza. Diagram 153-03C illustrates the relationship between Plaza and Paseo.

- (A) Plazas are subject to the planting area and point requirements Table 153-03G.
- (B) At least one-half of the required planting points shall be achieved with trees.
- (C) Plazas developed on structural podiums may satisfy all planting area and point requirements with raised planters and pots with a minimum inside dimension of 24 inches. Raised planters and pots for trees shall have a minimum inside width of 48 inches.

Diagram 153-03C CONCEPT ILLUSTRATION OF PLAZA & PASEO



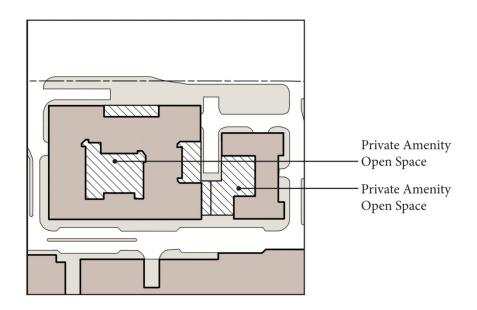
(2) Private Amenity Open Space

Private Amenity Open Space means a private outdoor area intended for the exclusive use of building occupants. Diagram 153-03D illustrates the Private Amenity Open Space.

- (A) Private amenity open spaces are subject to the planting area and point requirements Table 153-03G
- (B) Required planting may be achieved by trees, snrubs, or any combination of the two.

(C) Planting may be provided in raised planters and pots with a minimum inside dimension of 24 inches including onstructure planters. Raised planters and pots for trees shall have a minimum inside width of 48 inches.

Diagram 153-03D CONCEPTUAL ILLUSTRATION OF TYPICAL PRIVATE AMENITY OPEN SPACE



(3) Private Drives

Private drive means a nonpublic thoroughfare. Private drives connect public rights-of-way to multiple locations within a development. Diagram 153-03E illustrates private drives.

- (A) The number of trees required for each private drive frontage shall be calculated at the average rate of one 24inch box canopy tree for every 40 feet of private drive frontage. Tree spacing may be varied to accommodate site conditions or design considerations.
- (B) Trees shall be planted between the curb and the internal street wall. Where there is no street wall trees shall be located within 12 feet of the curb-line along that private drive frontage
- (C) Private drive trees shall be separated from improvements by the minimum distance shown in Table 142-04E in Section 142.0409 of the Land Development Code.

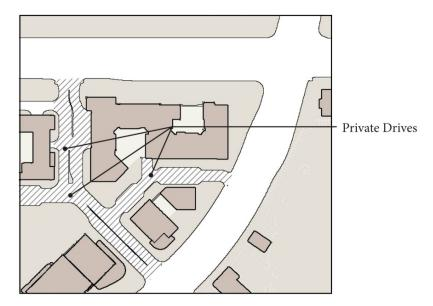


Diagram 153-03E TYPICAL PRIVATE DRIVES

- (g) Phasing of Mixed-Use Center
 - (1) A development phasing plan shall be required. The plan shall identify interim conditions, and the anticipated chronology of development including land use, structures, and public facilities and infrastructure.
 - (2) Projects shall be phased to provide supporting public facilities and infrastructure concurrent with their need and completed prior to occupancy of any structure within the specific phase.
 - (3) Public use areas shall be developed concurrent with any abutting development.
 - (4) Projects in future phasing plans shall be reviewed in accordance with a Process Two Substantial Conformance.

§153.0312 Open Space (OS)

(a) through (b) [No Change]

§153.0313 Floodway Zone

The use and development regulations of Land Development Code Chapter 13, Article 1, Division 2 (Open Space Zones) for the OF-1-1 zone apply.

§153.0314 Floodplain Fringe Zone

Land Development Code Chapter 14, Article 3, Division 1 (Environmentally Sensitive Lands Regulations) apply.

§153.0315 A-1-10 Agricultural Zone

The use and development regulations of Land Development Code Chapter 13, Article 1, Division 3 (Agricultural Zones) for the AR-1-1 zone apply.