# One Paseo

### A MAIN STREET FOR CARMEL VALLEY

## Carmel Valley Employment Center, Unit Two PRECISE PLAN AMENDMENT

# One Paseo



Vicinity Map

Applicant: Kilroy Realty, LP City of San Diego Project NO. 193036 Date: March 2012

#### TABLE OF CONTENTS

CHAP	TER 1   INTRODUCTION	5
1.1	Vision Statement	7
1.2	Description	8
1.3	Purpose & Authorization	9
1.4	Regional & Local Setting	10
1.5	City of San Diego General Plan	11
1.6	Carmel Valley Community Plan	11
1.7	Carmel Valley Planned District	14
1.8	Entitlement History	15
1.9	Existing Site Topography	16
1.10	Site Context	17
1.11	Regional & Local Circulation	20
1.12	Opportunities	21
1.13	Fundamental Principles	22
1.14	Organizing Concept Plan	23
CHAP	TER 2   LAND USE	27
2.1	One Paseo Land Use Plan	28
2.2	Land Use Components	29
2.3	Block Designation &	
	Land Use Summary	31
2.4	Open Space	32
2.5	Public Space	33
2.6	Additional Open Space	33
CHAP	TER 3   MOBILITY	37
3.1	Pedestrian Circulation	38
3.2	Vehicular Circulation	40
3.3	Parking Management	46
3.4	Bycycle Circulation	47
3.5	Transit	48
3.6	Transportation Demand	
	Management	49
CHAP	TER 4   DESIGN GUIDELINES	53
4.1	Overall Design Philosophy &	
	Considerations	54
4.2	Design Standards—Organizing	
	Elements	62
4.3	Design Standards—Land Uses	68

4.4 Design Standards—Additional Elements 76

#### CHAPTER 5 | LANDSCAPE DESIGN GUIDELINES

5.1	Landscape Design Intent &	
	Objectives	88
5.2	Landscape Master Plan	89
5.3	Landscape Components	90
5.4	Perimeter Conditions	91
5.5	Plazas	92
5.6	Private Amenity Space	93
5.7	Private Driveways	94
5.8	Hardscape & Street Furnishings	95
5.9	Irrigation	95
5.10	Maintenance	96

87

99

#### CHAPTER 6 | PUBLIC FACILITIES, SERVICES AND SAFETY

6.1	Public Facilities Financing Plan &				
	Facilities Benefit Assessment	100			
6.2	Water Service	100			
6.3	Sewer Service	101			
6.4	Storm Drains	101			
6.5	Electrical, Gas, Telephone &				
	Cable Television	102			
6.6	Police Service	102			
6.7	Fire & Emergency Services	103			
6.8	Library	103			
6.9	Public Schools	104			
6.10	Park & Recreation Facilities	104			
	ER 7   IMPLEMENTATION	107			
7.1	CEQA Compliance	108			
7.2	Phasing	108			
7.3	Zoning	109			
7.4	Street Activating Uses	109			
7.5	Site Development Permit &				
	Vesting Tentative Map	110			
7.6	Other Development	110			
	Permits/Approvals				
7.7	Review Process for	111			
	Subsequent Projects				
7.8	Density Transfers	112			
~					
CHAPT	ER 8   APPENDIX	114			

8.1 Plant List

#### TABLE OF CONTENTS

FIGUR	E	
1.4a	Regional Setting	10
1.4b	Local Setting	10
1.6a	Existing Carmel Valley Community Plan	12
1.6b	Amended Carmel Valley Community Plan	13
1.7a	Existing Carmel Valley Zoning	14
1.7b	Amended Carmel Valley Zoning	15
1.9a	Site Topography	16
1.10a	Site Context	17
1.10a 1.10b	Site Aerial	17
		17
1.10c	Site Aerial	
1.11a	Regional Circulation	20
1.12a	Opportunities	21
1.14a	Organizing Concepts	23
2.1a	Land Use Plan	28
2.3a	Block Diagram	31
2.3b	Land Use Summary	31
2.4a	Open Space Plan	32
0.1-		0.0
3.1a	Mobility Plan	38
3.2a	Private Driveway Hierarchy	40
3.2b	Private Driveway Section at Main Street	42
3.2c	Private Driveway Section at Market Street	43
3.2d	Private Driveway Section at First Avenue	44
3.2e	Private Driveway Section at Third Avenue	45
3.4a	Bicycle Circulation Type Designation	47
4.1a	Character Sketch	54
4.1b	Illustrative Site Plan at One Paseo	56
4.1c	Street Activating Uses	58
4.1d	Conceptual Elevation at One Paseo	60
4.1e	Precedent Photograph	61
4.2a	Character Sketch at One Paseo	62
4.2b	Character Sketch at One Paseo	64
4.2c	Precedent Photograph	65
4.2d	Conceptual Plan of a Paseo	66
4.2e	Character Sketch at One Paseo	67
4.3a	Precedent Photograph	68
4.3b	Precedent Photograph	70
4.30 4.3c	Conceptual Elevation at One Paseo	70
4.30 4.3d		72
	Precedent Photograph	
4.3e	Character Sketch at One Paseo	74
4.3f	Character Sketch at One Paseo	74
4.4a	Precedent Photograph	76
4.4b	Precedent Photograph	81
5.2a	Landscape Organizing Structure	89
5.3a	Street Trees	90
5.4a	Conceptual Perimeter Condition Site Section	91
5.5a	Character Sketch of Plaza at One Paseo	92
5.7a	Character Sketch of Main St at One Paseo	94

4 | CARMEL VALLEY DEVELOPMENT UNIT TWO | PRECISE PLAN AMENDMENT

# CHAPTER ONE INTRODUCTION

VISION STATEMENT

DESCRIPTION

PURPOSE & AUTHORIZATION

**REGIONAL & LOCAL SETTING** 

CITY OF SAN DIEGO GENERAL PLAN

CARMEL VALLEY COMMUNITY PLAN

CARMEL VALLEY PLANNED DISTRICT

ENTITLEMENT HISTORY

EXISTING SITE TOPOGRAPHY

SITE CONTEXT

**REGIONAL & LOCAL CIRCULATION** 

OPPORTUNITIES

FUNDAMENTAL PRINCIPLES

ORGANIZING CONCEPT PLAN

Figure 1.1a - Character Sketch at One Paseo depicting the Main Street environment. A combination of land uses, generous sidewalks, and landscape elements help define the Main Street at One Paseo.

REAL FLAT MERCEN

and a

6 F

**1.1 VISION STATEMENT** 

#### "I want to live here."

#### "This would be a great place to work."

"I can't wait to bring my friends here for dinner next Saturday night." ... these are the kinds of sentiments on which a vision is built.

Well-balanced, compact, efficient, diverse, economically and environmentally sensitive are just a few of the characteristics that define the One Paseo vision. By embracing these attributes, One Paseo provides a bridge between the 1975 Carmel Valley Community Plan and the fundamental values of the 2008 City of San Diego General Plan which emphasizes the desirability of creating a City of Villages.

The community plan, initially adopted in 1975, provided a number of broad goals which were largely written to prevent the many problems associated with urban sprawl. The framework of the community plan continues to be guided by several identifiable needs, such as establishing "a physical, social, and economically-balanced community;" and "a self-containment and feeling of community among the future residents of Carmel Valley."

The Carmel Valley Community Plan preserves natural open space, situates lower-density housing on the periphery and creates a more intensely developed town center core within defined neighborhoods. One Paseo represents one of the last developable infill properties within Carmel Valley. Located at the gateway to the community, this unique place will nurture and complement the fabric of Carmel Valley by linking the neighborhoods together with daily activities. A significant opportunity exists to apply contemporary planning concepts that are embodied within the San Diego City of Villages strategy included in the 2008 General Plan. The Land Use and Community Planning Element of the City's General Plan states that "a village is defined as the mixed-use heart of a community where residential, commercial, employment and civic uses are all present and integrated. All villages will be pedestrianfriendly and characterized by inviting, accessible, and attractive streets and public spaces."

One Paseo offers the opportunity for placemaking to create a compact, walkable mixed-use community village. The proposed land use pattern vibrantly combines a lively mixture of retail, homes, entertainment, boutique hotel and workplaces. Main Street, the centerpiece of One Paseo, recalls the nostalgia of traditional small town values while looking to the future. Carmel Valley will benefit from creating a community-defining hub of consumer activity and social interaction in a way that will authentically expresses the personality and culture of Carmel Valley.

#### 1.2 DESCRIPTION

Located at the intersection of Del Mar Heights Road and El Camino Real, on a parcel of approximately 23.6 acres, One Paseo aims to become a mixeduse Community Village. Organized around five major blocks (Blocks "A" to "E") all connected by a retail-driven, human-scaled Main Street, featuring public plazas and open-air seating for restaurants. Site circulation establishes a system of paseos within a pedestrian-friendly and active public environment, defined by a variety of uses, and accommodates ample parking. Auto court dropoff areas activate addresses for major land uses.

Secondary streets connect Del Mar Heights Road and El Camino Real, linking the project with the greater community and the adjacent town center. Landscape along the major arterials buffers the project edges and provides pedestrian and bicycle connections to this development and to other community amenities.

Utilizing the sloped topography, the project massing varies across the site, providing a unique project character. Massing along Main Street is lower in height, allowing ample daylight to reach public spaces while maintaining a pedestrian sense of scale. Second level terraces and residential balconies overlook Main Street, adding a further element to the mix of uses below, and contributing to a diversity of occupants and a variety of changing activities.

Parking structures along Main Street are either wrapped with buildings or are below grade. Parking garage entry points are located throughout One Paseo with mid-block passages that release parking patrons into public spaces directly from the garage structures.

#### 1.3 PURPOSE & AUTHORIZATION

The implementation section of the Carmel Valley Community Plan establishes that precise plans be approved for each identified development unit prior to approval of zoning changes, planned development permits, subdivision maps or issuance of grading/ building permits. Community plans are intended to provide guidelines, proposals and concepts for future development. As a framework, these long-range planning documents allow for a great deal of flexibility in determining exactly how individual development units will take shape. The Carmel Valley Community Plan does not determine net densities. building unit design, final road alignments or the exact location of all public facilities.

The precise plan provides a connection between the broad goals and principles of the Carmel Valley Community Plan and the detailed design plans that are required as part of discretionary permits. The Carmel Valley Community Plan notes that individual precise plans should:

- Conform generally with the Carmel Valley Community Plan objectives and proposals in terms of overall density, neighborhood concept, open space delineation and major and collector street patterns;
- Illustrate the complete circulation system, including local streets and transit, and further indicate how the system will relate to the total Carmel Valley circulation system;
- Describe the timing of necessary public facilities through the assessment district and fees approach to serve the development.

A primary objective of this precise plan amendment is to articulate overall design concepts and establish guidelines for future development within One Paseo. The intent is to allow design professionals to express their creativity without dictating a particular architectural style or vocabulary. In many instances, more than one proposed solution would be considered acceptable for implementation within the context of the overarching vision. Figures such as renderings and photographs which illustrate the specific placement of buildings or project-related details in the precise plan amendment are representative interpretations that will be subject to future refinements and ultimate approval by the City.

#### 1.4 REGIONAL & LOCAL SETTING

One Paseo is located within the Carmel Valley community planning area. Located in the northwestern corner of the City of San Diego, Carmel Valley is approximately 22 miles north of the downtown metropolitan core. The community is bordered to the north by the communities of Pacific Highlands Ranch, Fairbanks Ranch and the North City Future Urbanizing Area Subarea II, to the south by Torrey Hills, Los Penasquitos Canyon Preserve and Del Mar Mesa, to the west by the City of Del Mar and Torrey Pines, and to the east by Pacific Highlands Ranch and Del Mar Mesa. The Pacific Ocean is approximately 2 ½ miles west of One Paseo.

The approximately 23.6-acre precise plan amendment area is situated in the north central portion of Carmel Valley approximately one-half mile east of Interstate 5, at the intersection of Del Mar Heights Road and El Camino Real. The generally triangular shaped site is bounded by Del Mar Heights Road, El Camino Real and High Bluff Drive.



Figure. 1.4a Regional Setting



Figure. 1.4b Local Setting

#### 1.5 CITY OF SAN DIEGO GENERAL PLAN

In 2008, the City of San Diego completed a comprehensive amendment to the General Plan. This document "provides policy guidance to balance the needs of a growing city while enhancing the quality of life for current and future San Diegans." The General Plan includes a strategic framework and ten elements (Land Use and Community Planning, Mobility, Urban Design, Economic Prosperity, Public Facilities, Services & Safety, Recreation, Conservation, Historic Preservation, Noise, and Housing).

A central focus of the updated General Plan is to promote San Diego as a "City of Villages." According to the General Plan, "a village is defined as the mixed-use heart of a community where residential, commercial, employment, and civic uses are all present and integrated. All villages will be pedestrian-friendly and characterized by inviting, accessible, and attractive streets and public spaces. Public spaces will vary from village to village, consisting of well-designed public parks or plazas that bring people together. Individual villages will offer a variety of housing types affordable for people with different incomes and needs. Over time villages will connect to each other via an expanded regional transportation system."

The General Plan establishes goals, policies and a strategy for developing and sustaining a hierarchy of mixed-use village types that complement the existing fabric or help achieve desired community character.

Policies and objectives established for One Paseo reflect the General Plan. Within the Precise Plan Amendment, references from the various elements of the General Plan have been cited in parenthesis to demonstrate conformance. In some instances, more than one General Plan policy is applicable so the primary one is noted. For a more detailed evaluation of the PPA conformance to the General Plan, the reader may consult the Final Environmental Impact Report.

#### 1.6 CARMEL VALLEY COMMUNITY PLAN

In February 1975, the City Council approved the North City West (now known as Carmel Valley) Community Plan for approximately 4,300 acres. The community plan proposed to reduce sprawl by confining development to mesa tops while leaving the canyons untouched. Planned development would be centered on a more intense core surrounded by decreasing residential densities.

The vision of the original community plan has served the area well. In 2010, Carmel Valley had approximately 36,000 residents and approximately 13,000 homes. The City of San Diego characterizes Carmel Valley as a "...newer, master-planned community that has matured into a place where people can live, work and play. Families with children are attracted by the large houses and award-winning schools. Area amenities and easy access to much of San Diego County makes the commercial center of Carmel Valley ideal for corporate offices, hotels, shopping and restaurants." Households are affluent compared to the typical household in the city, with average household incomes twice the citywide average.

In October 1981, the North City West (Carmel Valley) Development Unit Number Two Precise Plan was adopted for an area described by Interstate 5, Del Mar Heights Road and Camino Real Road. The Employment Center Precise Plan envisioned this area becoming a "tightly controlled business park of the highest quality." As Carmel Valley grew, the industrial-office park envisioned in the community plan began to take shape. Carmel Valley has become a major employment area and a center for the technology industry and the professionals that service that sector. The proposed amendment for One Paseo would add a new section to the Employment Center Precise Plan.

A MAIN STREET FOR CARMEL VALLEY | 11

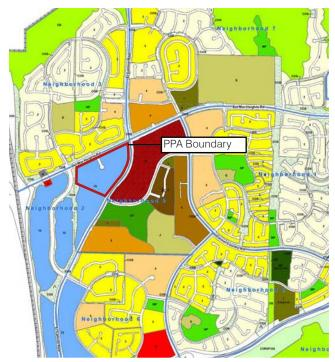


Figure. 1.6a Existing Carmel Valley Community Plan



Five years later, the City Council approved the North City West (Carmel Valley) Town Center Development Unit 9 Precise Plan for an area consisting of approximately 168 acres. Located southeast of the intersection of Del Mar Heights Road and El Camino Real, the precise plan provides for a variety of commercial, residential and community facilities. One of the focal points of the Town Center neighborhood is the existing Del Mar Highlands Town Center, which consists of a supermarket, drugstore, movie theatre and approximately 70 shops and restaurants. Other significant uses within Unit 9 include an 18-acre community park, public library, middle school, elementary school and approximately 2,000 multi-family dwelling units.

#### Existing Land Use Designation

The City General Plan land use designation for the amendment area is "Industrial Employment." The Carmel Valley Community Plan designates the site as a portion of the much larger "Employment Center."

The Economic Prosperity Element of the General Plan identifies a hierarchy of industrial lands on Figure EP-1 (Industrial and Prime Industrial Identification). Prime Industrial lands support export-oriented base sector activities such as warehouse distribution, heavy or light manufacturing, research and development uses. The objective of identifying prime industrial lands is to establish policies that protect employment land for base sector industries. Converting Prime Industrial Lands to other purposes is subject to demonstrating that preservation of industrial land and other base sector activities is no longer necessary.

Figure EP-1 of the Economic Prosperity Element of the City's General Plan identifies the Employment Center in Carmel Valley (which includes the precise plan amendment area) as an

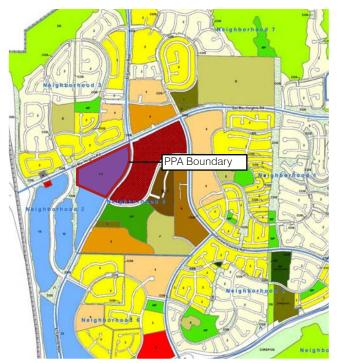



Figure. 1.6b Amended Carmel Valley Community Plan



"Area Where Other Industrial Land Policies Apply" rather than being considered a protected Prime Industrial Area.

#### Proposed Land Use Designation

To accommodate the mix of uses proposed for One Paseo, an amendment to the Carmel Valley Community Plan is being proposed from "Employment Center" to "Community Village." As described in the General Plan, villages will differ depending on community needs. Table LU-4 of the General Plan identifies Multiple Use as a General Plan Land Use Designation and identifies several corresponding community plan land use designations depending on uses, service radius and residential density.

A Community Village provides, "Housing in a mixed-use setting and serves the commercial needs of the community-at-large, including the industrial and business areas. Integration of commercial and residential use is emphasized, civic uses are an important component, retail, professional/administrative offices, commercial recreation facilities, service businesses, and similar types of uses are allowed."

The General Plan states that Community Village and Neighborhood Village Centers, which range in size from just a few acres to more than 100 acres, should be located in almost every community planning area. Community Villages are intended to serve a larger area and have a more significant employment component than a Neighborhood Village.

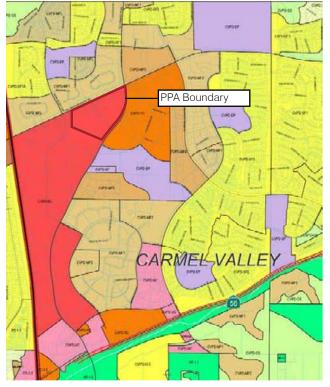


Figure. 1.7a Existing Carmel Valley Zoning

Legend

City of San Diego Bou Community Plan Area	
Parcels	
AR-1-1	IH-2-1
AR-1-2	🔲 IL-2-1
CC-1-3	🔲 IL-3-1
CN-1-2	IP-2-1
CO-1-2	OC-1-1
CV-1-2	OF-1-1
CVPD-EC	📒 OP-1-1
CVPD-EP	OP-2-1
CVPD-MF1	OR-1-2
CVPD-MF2	RM-1-1
CVPD-MF3	= RM-1-2
CVPD-MF4	RM-1-3
CVPD-MFL	RM-2-5
CVPD-NC	RM-3-7
CVPD-OS	RM-5-12
CVPD-SC	RS-1-14
CVPD-SF	😑 RS-1-3
CVPD-SF1	C RS-1-4
CVPD-SF1A	RS-1-6
CVPD-SF2	RS-1-7
CVPD-SF3	E RX-1-1
CVPD-SF4	
CVPD-SP	
CVPD-TC	
CVPD-VC	

#### 1.7 CARMEL VALLEY PLANNED DISTRICT

#### Existing Zoning

Zoning regulations for the site are governed by the Carmel Valley Planned District (CVPD) and the City's Land Development Code. The purpose of the Planned District is to implement the Carmel Valley Community Plan and the various precise plans that have been adopted for particular neighborhoods. If the citywide Land Development Code and the CVPD conflict, the regulations of the Planned District apply.

The current zoning of the property is "CVPD-EC" (Carmel Valley Planned District-Employment Center). This zone was established to facilitate the implementation of the Neighborhood 2 Precise Plan. The development regulations of the CVPD-EC zone have a floor area ratio (FAR) of 0.5, which would potentially permit a maximum of approximately 510,000 square feet of employment center uses on this site. The existing zone does not have a maximum structure height limit for areas which are located west of El Camino Real.

#### Proposed Zoning for the Site

Accompanying this precise plan amendment is a rezone which would change the Carmel Valley Planned District to "CVPD-MC" (Carmel Valley Planned District-Mixed-Use Center). The purpose of the Mixed-Use Center Zone is to create a compact, multi-functional, pedestrianoriented mixed-use Community Village. The CVPD-MC zone provides for a wide diversity of uses including retail sales, commercial services, offices and residential multiple dwelling units.

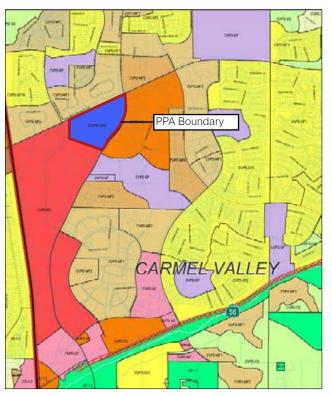


Figure. 1.7b Amended Carmel Valley Zoning

Legend

	City of San Diego Boundary		
	Community Plan Areas		
	Parcels		
-	AR-1-1		IH-2-1
	AR-1-2		IL-2-1
	CC-1-3		IL-3-1
	CN-1-2		IP-2-1
	CO-1-2		OC-1-1
	CV-1-2	-	OF-1-1
	CVPD-EC	-	OP-1-1
	CVPD-EP		OP-2-1
	CVPD-MF1		OR-1-2
	CVPD-MF2		RM-1-1
	CVPD-MF3	-	RM-1-2
	CVPD-MF4		RM-1-3
	CVPD-MFL	-	RM-2-5
	CVPD-NC	-	RM-3-7
	CVPD-OS	-	RM-5-12
	CVPD-SC		RS-1-14
	CVPD-SF		RS-1-3
-	CVPD-SF1		RS-1-4
	CVPD-SF1A		RS-1-6
	CVPD-SF2		RS-1-7
	CVPD-SF3		RX-1-1
5	CVPD-SF4		
	CVPD-SP		
-	CVPD-TC		
	CVPD-VC		
	CVPD-MC		

#### **1.8 ENTITLEMENT HISTORY**

On May 30, 1986, the Planning Commission approved a four-lot parcel map for approximately 33 acres which included the subject property and an area that has since been developed as the headquarters for Neurocrine Biosciences. Both properties were subsequently graded consistent with the approvals granted by Tentative Parcel Map 86-0276.

On January 3, 1990, the Planning Commission approved North City West Development Permit No. 90-0588 to construct a 24,828-square-foot two-story commercial office on a vacant 1.4 acre property on one of the parcels. Del Mar Place, proposed for the southwest corner of Del Mar Heights Place, east of High Bluff Drive, west of El Camino Real, was never constructed, and the permit is no longer valid.

#### 1.9 EXISTING SITE TOPOGRAPHY

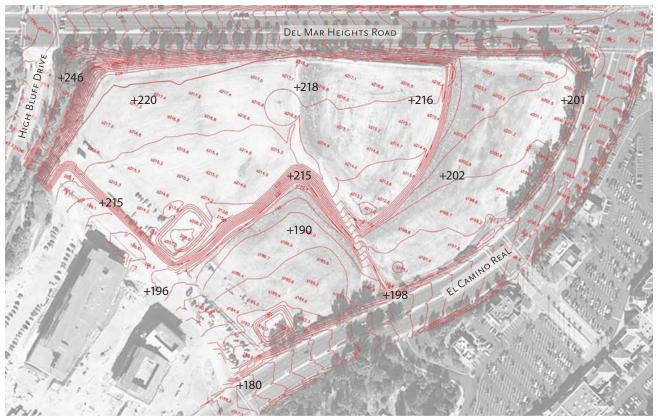


Figure. 1.9a Site Topography

The property was graded a number of years ago into three terraced pads to accommodate industrial/office uses. Reconfiguring the property will need to respect the needs of pedestrians. With a significant difference in topography of 66 feet, this site requires specific attention to make vertical connections. These vertical opportunities afford the development of an architectural massing that provides overviews and view sheds that link the blocks and program elements together.

Major grade changes along the property lines are as follows:

 A 66-foot change in elevation from the corner of High Bluff Drive and Del Mar Heights Road sloping down to the corner of the site boundary along El Camino Real.

- A 45-foot change in elevation along Del Mar Heights Road, from the intersection of High Bluff Drive and Del Mar Heights Road down to the corner of El Camino Real and Del Mar Heights Road.
- A 19-foot change in elevation along El Camino Real, from the Intersection of Del Mar Heights Road and El Camino Real sloping down to the corner of the site boundary.

#### 1.10 SITE CONTEXT

One Paseo represents one of the last in-fill opportunities in Carmel Valley. The site is located in a transitional area between the office/industrial development of the Employment Center and residential neighborhoods to the north and east. The immediate area surrounding One Paseo is marked by a wide diversity of uses (commercial retail, employment, residential and a cluster of civic uses including a community park/recreation center, library, and several schools).

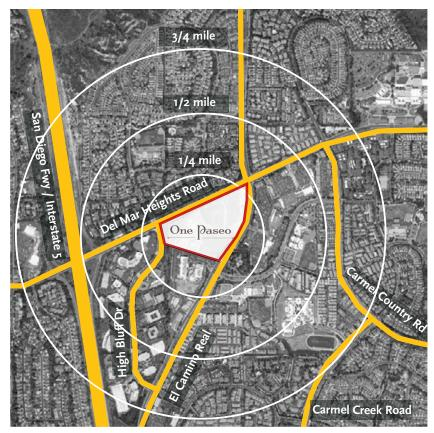




Figure. 1.10b Site Aerial



Figure. 1.10c Site Aerial

Figure. 1.10a Site Context

#### 1.10 SITE CONTEXT (CONTINUED)

#### West

#### A Interstate 5

Interstate 5, which has a length of almost 800 miles, is a major north-south route of the Interstate Highway System. The southern most portion of Interstate 5 starts at the San Ysidro Port of Entry at the U.S.-Mexico border and proceeds north through San Diego, through the length of California and crosses into Oregon. Interstate 5 provides regional access to the site from north and south bound interchanges at Del Mar Heights Road.

#### B Del Mar Heights Road Shell Station

A full-service gas station located at 3015 Del Mar Heights Road.

#### C Highlands Corporate Center

A series of two-to six-story Class-A office buildings are located along Del Mar Heights Road and High Bluff Drive. Among major occupants are Hydrologic Research Center, Modis Recruiting Services, James J. Reynolds Law Offices and Sequel Pharmaceuticals.

#### North

D Carmel Valley-Neighborhood 3 The 290-acre Neighborhood 3 Precise Plan provides for a maximum of 1,199 dwelling units, open space, a neighborhood park and elementary school. The overall density of Neighborhood 3 is 6.8 dwelling units per residential acre. The housing mix includes singlefamily detached (up to 5 du/per acre), lower density attached (5-10 du/per acre) and higher density attached (10-14 du/per acre).

#### Northeast

E Carmel Valley-Neighborhood 7 Carmel Valley-Neighborhood 7 is located across from the Del Mar Highlands Town Center. A pedestrian bridge links Neighborhood 7 to the commercial center. Signature Point, a luxury apartment complex, is located east of El Camino Real and north of Del Mar Heights Road. This multi-family community has been developed at approximately 26 du/per acre. The project offers one, two and three bedroom apartments. The complex includes a number of amenities including a swimming pool, tennis courts, saunas, sand volleyball courts, tot lot, fitness center, locker rooms, basketball courts, BBQ area, and a media center. Further to the east and north along Del Mar Heights Road is City of San Diego Fire Station 24 and Torrey Pines High School.

#### East

#### **F** Del Mar Highlands Town Center

This approximately 30-acre open air shopping center features a major grocery and drug store, movie theater, shops, restaurants, plaza, and amphitheater. Primary access to the commercial center is from El Camino Real and Del Mar Heights Road. Opened in 1989, the Del Mar Highlands Town Center is undergoing a major renovation.

#### G Carmel Valley Community Park and Recreation Center

Located on Townsgate Drive, the Carmel Valley Recreation Center includes outdoor courts, tot lot, playground, picnic areas, a multi-purpose athletic field, tennis courts, a full size gymnasium, meeting room, game room, craft room, and a swimming pool.

#### H Carmel Valley Middle School

The San Dieguito Unified School District operates the Carmel Valley Middle School which is located east of the site. The award-winning school opened in 1999 and serves more than 1,300 students.

#### Pell Place

Built in 2005, Pell Place includes 316 one- and two-bedroom condominiums which are located off Townsgate Drive by the community park.

#### J Carmel Valley Library

A City of San Diego branch library located at 3919 Townsgate Drive.

#### Southeast

#### K The Heights @ Del Mar

Developed in 2004, this office complex of approximately 13.8-acres is located at 12770 and 12790 El Camino Real. The campus includes a three-story office building and three-story laboratory/office building occupied by Neurocrine Biosciences, a vacant office pad, as well as a cafe, gym, library, two subterranean parking garages and an outdoor amphitheater with a water feature.

#### L Northwestern Police Substation

This single-story facility is located at 12592 El Camino Real. The six-acre site contains an approximately 22,000-square-foot building, light vehicle maintenance area, fueling and car wash.

#### M Carmel Valley Skate Park

This municipal recreational facility includes an in-place concrete bowl, railings, stairs, banks, ledges and night lighting. It is located on El Camino Real, adjacent to the police substation and across from the community park.

N Residential Neighborhood- Elijah Court Consisting of one, two and three-bedroom condominium units ranging from 700 to 1,400 square feet.

#### 1.11 REGIONAL & LOCAL CIRCULATION

Regional vehicular access to the site is available from:

- Interstate 5, an eight-lane freeway, that runs north-south with a posted speed limit of 65 miles per hour. Interchanges have been constructed at I-5 north and south at Del Mar Heights Road.
- SR 56, a four-lane freeway, that runs eastwest, south of the project site. SR-56 provides access between I-5 to the west and I-15 to the east. The posted speed limit is 65 miles per hour.
- Significant roadways in the immediate vicinity include:
- Del Mar Heights Road is generally an eastwest trending roadway between Mango Drive and Carmel Canyon Road. This portion of the roadway has a functional classification of a five-lane major roadway. From Portofino Drive to the I-5 northbound ramps, it has a functional classification of a five-lane prime arterial and a six-lane major roadway between the I-5 northbound ramps to High Bluff Drive. From High Bluff Drive to Carmel Canyon Road, Del Mar Heights Road is functionally and ultimately classified as a six-lane prime arterial. The roadway section includes 102 feet with a posted speed of 40 miles per hour. Parking is not allowed along this section of the roadway. Bike lanes are located on both sides of the road.
- El Camino Real generally runs in a north-south direction. It has a functional classification of a two-lane collector from Via de la Valle to Derby Downs Road, an ultimate classification of a four-lane major from Derby



Figure. 1.11a Regional Circulation

Downs Road to Del Mar Heights Road, a functional classification of a six-lane major from Del Mar Heights Road to Valley Centre Drive, and a functional classification of a fivelane major from Valley Centre Drive to Carmel Valley Road. El Camino Real varies in width from 40 to 102 feet. The posted speed limit is 50 miles per hour for most of the roadway. Bike lanes are available along both sides of the road near the site.

 High Bluff Drive is a generally north-south trending roadway and is constructed with three-lanes on the north-bound side of the roadway and as a four-lane collector on the south-bound side of the roadway. The posted speed is 30 miles per hour. No parking is allowed along High Bluff Drive. Bike lanes are available along both sides of the road.

#### **1.12 OPPORTUNITIES**



Figure. 1.12a Opportunities Diagram

The amendment area is:

- Sufficiently sized to provide a multiplicity of land uses.
- Adjacent to a wide-variety of private and public land uses that are complementary to a mixed-use environment.
- Close to important components of the regional and local circulation network.
- Near existing community amenities located in the Town Center including a community park, schools, fire station and library.

The amendment area will:

- Implement the community plan objective of a balanced community by offering an on-site mixture of land uses.
- Provide a pedestrian friendly environment that promotes a healthy and walkable lifestyle for existing and future residents and visitors.
- Offer a Main Street as an identifiable place for public gathering and social interaction.
- Retain and expand existing employment opportunities and new revenues for the City.
- Implement sustainable practices.
- Enhance Carmel Valley as "a place to live, work, and play."

#### **1.13 FUNDAMENTAL PRINCIPLES**

According to the San Diego Association of Governments, Smart Growth is a compact, efficient and environmentally sensitive pattern of development that provides people with additional travel, housing, and employment choices by focusing future growth away from rural areas, and close to existing and planned job centers and public facilities.

Based on the experience of communities around the nation that have used smart growth approaches to create and maintain great neighborhoods, the Smart Growth Network (listed on the EPA Website) developed a set of ten basic principles:

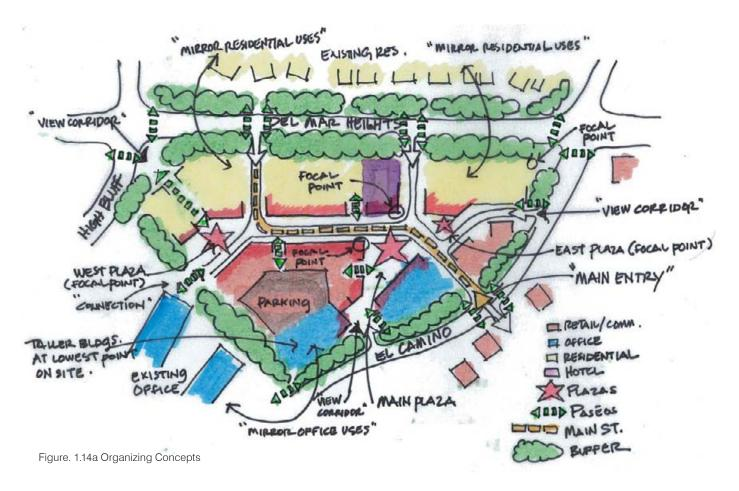
- 1. Mix land uses.
- 2. Take advantage of compact building design.
- 3. Create a range of housing opportunities and choices.
- 4. Create walkable neighborhoods.
- 5. Foster distinctive, attractive communities with a strong sense of place.
- 6. Preserve open space, farmland, natural beauty, and critical environmental areas.
- 7. Strengthen and direct development towards existing communities.
- 8. Provide a variety of transportation choices.
- 9. Make development decisions predictable, fair, and cost-effective.
- **10.** Encourage community and stakeholder collaboration in development decisions.

The following principles, which align with the Smart Growth Principles, reflect the underlying vision for One Paseo:

- Emphasizing the pedestrian experience and overall public realm through thoughtful planning and design.
- Providing a strong commercial base, which creates a diversity of employment opportunities, while enhancing and promoting economic activity.
- Attracting a wide range of individuals through a multi-functional environment, including: housing, work, visitor accommodations, shopping, culture, entertainment, and public space.
- Providing a connected system of private driveways and paths both internally and to surrounding uses, allowing people to choose from a variety of transportation modes including walking and biking.
- Offering a variety of pedestrian-friendly public and private spaces.
- Incorporating sustainability principles into the project.
- Upholding positive relationships to Carmel Valley and its adjacent neighborhoods by respecting and understanding the context and overall community goals.
- Affording new opportunities for social interaction and community cohesiveness.

#### 1.14 ORGANIZING CONCEPT PLAN

A number of important "big-picture" considerations guided the design of One Paseo from the earliest concept sketches. The organizing concept plan for One Paseo is based around a Main Street spine, public spaces, and a mix of uses spread over five blocks which provide the activity and diversity that promotes a true "place." One Paseo has streets, plazas and paseos that are both walkable and humanscaled, each with its own character and function. These streets connect and tie into the fabric of the existing community, providing for convenient community access. Uses are comprised of retail and other street activating uses within plazas and the ground floor of buildings; offices and residential units that create a live-workplay atmosphere vital in creating vibrant and sustainable places. Residential uses are placed adjacent to existing residential areas. Office buildings are located at the lower elevations to minimize the visual impact. The majority of the parking is either underground, or screened from view. Careful planning is used throughout One Paseo, and the following plan illustrates the various underlying concepts:



# CHAPTER TWO LAND USE

ONE PASEO LAND USE PLAN LAND USES COMPONENTS BLOCK DESIGNATION & LAND USE SUMMARY OPEN SPACE PUBLIC SPACE ADDITIONAL OPEN SPACE

Figure 2.0a - Character Sketch at One Paseo



#### INTRODUCTION

The One Paseo land use element responds to the opportunities which are intrinsic to the site and fulfills the identified vision, goals and objectives for this mixed-use Community Village. The One Paseo Land Use Plan (p.28) and Summary Table (p.31) define the various land use components and development intensities which are combined to create the optimal integration of jobs, homes, visitor accommodations, shopping, dining, entertainment and recreation uses linked by an efficient network of pedestrian sidewalks and vehicular streets.

#### Goals

Promote a variety of land uses that benefit Carmel Valley and are convenient for future residents and employees of One Paseo.

- Opportunities shall be designated for creative vertical (stacked) and horizontal (side-by-side) mixed-use development.
- The placement of land uses within One Paseo shall generally "mirror" existing adjacent off-site land uses.
- Land uses shall be situated to create a Main Street and encourage pedestrian activity.
- Integrated uses emphasize a sense of community, visual diversity, choice of lifestyle, and opportunities for social interaction.
- At buildout, parking shall not be a dominant land use as spaces will be largely within enclosed structures rather than in highly visible surface lots.

#### 2.1 ONE PASEO LAND USE PLAN

The Land Use Element of the PPA supplements the overall Community Village land use designation with more detail. The graphics, table, and narrative included in this chapter collectively act as the land use element for the Community Village. The One Paseo Land Use Plan identifies land use, circulation, and open space in a diagrammatic form. It creates the spatial relationships which promote a cohesive pattern of mixed-use development. The accompanying text includes a definition for the various land use designations. Maximum development limits for residential and non-residential development by specific blocks are established by the Summary Table. Figure 2.1a illustrates the eight key land use components that compromise One Paseo.



#### 2.2 LAND USE COMPONENTS

#### Retail and Commercial Sales

This land use category provides for a variety of facilities for the sale and purchase of commodities and professional/personal services. It is intended to create community and neighborhood shopping opportunities that will satisfy the residents of Carmel Valley and One Paseo. As the focal point for retailing, Main Street may include stores for clothing, toys, home furnishings, eating and drinking establishments, entertainment activities and other comparable uses permitted by the applicable zone.

Retail and commercial sales may be located in mixed-use, vertically-stacked structures, the ground level of office buildings, stand-alone structures and kiosk/pushcarts.

#### Offices

This land use category includes the type of administrative/professional business offices that are currently found within the Employment Center. Sectors that may be housed within this designation could include legal, engineering, technology, scientific research, financial services, insurance, real estate, marketing, medical, and other health care-related fields.

The ground level of the offices particularly those adjoining the main plaza area, will be encouraged to accommodate business support services and retail/food services for visitors and employees to One Paseo.

An area for corporate offices, has been designated along the El Camino Real corridor. It is also envisioned that a limited amount of office space may be located on Main Street as part of the mixed-use land use designation.

#### Multi-Family Residential

This designation provides for multiple dwelling units at a maximum overall density of 29 du/ acre. The total number of permitted dwelling units shall be calculated on the gross acreage of the precise plan amendment area and distributed without regard to lot boundaries.

Buildings in this category may include for-sale and rental housing including condominiums, traditional apartments, townhouses, duplexes and other multiple-family-style buildings. Housing within One Paseo will be accompanied by private amenities, such as on-site recreational areas for common use and private open space.

The ground level of multi-family structures depicted for mixed-use along Main Street will feature commercial/retail uses and/or drinking/ eating establishments.

As illustrated on the One Paseo Land Use Plan, multi-family residential adjoins Del Mar Heights Road, Market Plaza, First Avenue, Third Avenue and Main Street.

#### Visitor Accommodations

Visitor Accommodations such as hotels provide temporary lodging in guest rooms or guest units, for compensation. Accessory uses may include meeting facilities, swimming pools and other recreational facilities for the exclusive use of guests, limited storage, restaurants, bars, retail sales and ancillary offices.

#### 2.2 LAND USE COMPONENTS (CONTINUED)

#### Mixed Use

As noted on the One Paseo Land Use Plan, specific areas have been identified for mixeduse. This category is intended to create a uniquely diverse and convenient environment that activates the street scene. Mixed-use is defined as a combination within the same building or lot area of at least two of the following: multi-family dwellings, retail/commercial sales and services, hotel, eating/drinking establishments, and offices.

#### Civic

Civic refers to areas designated and used by the public for common purposes. This use type includes publicly accessible gathering places such as plazas and paseos. Civic spaces will generally be located at the intersection of important streets, and anchor prominent locations.

#### Perimeter Open Space

Definition and description of perimter open space may be found in section 2.4 Open space.

#### Parking Facility

Parking within the precise planning area will be located within underground parking structures, surface parking lots or above-ground facilities. The first two types of parking are considered accessory to other land uses and are not covered within this land use category. A Parking Facility designation is reserved for areas containing building(s) that meet the following criteria: 1) The predominate use of the structure is for the temporary storage of motor vehicles, 2) the structure is intended to offer parking for multiple non-residential buildings.

#### 2.3 BLOCK DESIGNATION & LAND USE SUMMARY

#### Block Designation

In the built environment, places are defined by their blocks and streets. Blocks need to be walkable in length and organized into a finegrained pattern for an increased sense of location and direction. Pedestrian-friendly blocks typically range somewhere between 300 and 600 feet, with longer blocks broken by paseos. (refer to General Plan Policies UD-C.6d). One Paseo is comprised of five pedestrian-friendly blocks, each made up of varying uses to create a multifunctional walkable environment. The following table establishes maximum development for the precise plan amendment area.



```
Figure. 2.3a Block Diagram
```

Block	Acres	Retail and C Sal		Off	îces	Visitor Accommodations (No. of Rooms)	Multi-Family Residential (Dwelling Units)	Total *
		Retail	Cinema **	Corporate Office	Professional Office ***			
А	4.7	65,610 sf					194	65,610 sf (GLA) + 194 DU
В	4.7	38,940 sf				150	181	38,940 sf (GLA) + 150 Rms + 181 DU
С	4.3	14,800 sf					233	14,800 sf (GLA) + 233 DU
D	5	61,190 sf	50,000 sf	270,000 sf	21,000 sf			402,190 sf (GLA)
E	4.9	39,460 sf		245,000 sf				284,400 sf (GLA)
Total *	23.6	220,000 sf	50,000 sf	515,000 sf	21,000 sf	150	608	806,000 sf & 150 rooms & 608 DU

#### Land Use Summary

Figure. 2.3b Land Use Summary

\* Gross Leasable Area (excludes parking structures).

\*\* Cinema consists of up to 10 screens

\*\*\* Professional Office (located on Main Street)

#### 2.4 OPEN SPACE

The proper planning and design of open space plays an important role in placemaking and is an essential component of a successful mixed-use neighborhood. Open Space types are defined by a combination of certain physical constants, including the relationship between their intended use, size, landscaping and adjacent buildings. Open space can have many forms and functions, and be categorized into areas used for public or private purposes. Consistent with the City General Plan, One Paseo will encourage the provision of approximately 10 percent of a project's net site area as public space. Public space may be provided in the form of plazas, paseos, greens, gardens, pocket parks, amphitheaters, community meeting rooms, public facilities and services, and social services (refer to General Plan Policies UD-A.5; UD-A.7). These areas may be privately owned and maintained provided they are open to the public for a shared purpose. Information about population based parks may be found in Section 6.10.



Figure. 2.4a Open Space Plan

# 2.5 PUBLIC SPACE

#### Plazas

Plazas are intended to provide a formal open space to serve as a gathering place for civic, social, and commercial purposes. Plazas are usually located in areas where land uses are more diverse and there is potential for a greater level of pedestrian activity and movement. They are spatially defined by building frontages or landscaping, and typically consist of formal and naturalistic landscape, combining paths, lawn, and tree planting. Plazas can include a combination of active uses (playgrounds, informal or unstructured recreation) and passive uses (seating, strolling, relaxing).

#### Paseos

Paseos are spaces specifically for pedestrians integrated into the overall circulation network, and connect to the larger more public open spaces. They reduce the overall block length, extend retail and dining opportunities, and reinforce the pedestrian scale at sidewalk level (refer to General Plan Policies UD-C.6d). These types of spaces offer connections to residential lobbies, parking facilities and other types of open spaces throughout the project.

# 2.6 ADDITIONAL OPEN SPACE

# Landscape Buffer

This land use category encompasses landscaped areas located on the boundaries of One Paseo. Landscape buffers, which are located along Del Mar Heights Road and El Camino Real, serve to define edge conditions and provide separation and screening for adjoining off-site land uses.

## Private Amenity Area

Open space that is not publicly accessible or is available only to limited users and is not available to the public on a regular or constant basis is defined as "private." Private terraces, balconies, and courts that contain both passive and active uses, such as pools, leisure areas, and semi-private dining opportunities that meet the residents' needs will be provided throughout the residential zones of the project. The terraces and courts will be raised from sidewalk level to provide an element of privacy from the public zone. Welldesigned landscapes will inhabit these spaces and soften the hardscape, providing shade to certain areas.

# CHAPTER THREE MOBILITY

PEDESTRIAN CIRCULATION

VEHICULAR CIRCULATION

**BICYCLE CIRCULATION** 

PARKING MANAGEMENT

TRANSIT

TRANSPORTATION DEMAND MANAGEMENT

Figure 3.0a - Character Sketch at One Paseo looking down Main Street.

1-prol

ALAGrid

Z

All



# INTRODUCTION

The overall circulation network for One Paseo has been planned to achieve a high degree of compatibility between pedestrians and vehicles. One Paseo is planned as a "park once" environment, where people are encouraged to park in one place and then make stops on foot, rather than driving from one destination to another. Creating the type of environment where it's easy for people to walk between destinations requires design principles that reinforce the pedestrian experience.

# Goals

- Private driveways shall be designed to balance the needs of automobiles with the needs of pedestrians, bicyclists, and transit.
- Multiple connections to the existing street network will be provided, while walking and biking from off-site areas through pedestrian-oriented design at site perimeters shall be encouraged.
- The design of the mobility element recognizes the importance of a walkable, bicycle and pedestrian friendly village to overall public health.
- Traffic speeds, volumes, and through-traffic shall be minimized by appropriate street planning and design.
- The highest standards of safety and security for all motorized and non-motorized modes of transportation shall be enforced.
- A "park once" policy will be instituted and shared parking opportunities between uses shall be identified.

## 3.1 PEDESTRIAN CIRCULATION

#### Discussion

A comfortable, safe, and inviting walking environment is essential for a successful public realm. The pedestrian circulation network throughout One Paseo will provide several opportunities for social interaction, including generous and inviting sidewalks, public open spaces, and streetscape amenities that encourage pedestrian use. A vibrant and active streetscape will be achieved through the careful programming and placement of retail uses, as well as providing storefront windows for visibility toward the street and interest for the passerby. In addition to street-side walkways, mid-block passages and paseos will be provided to shorten the overall block length and provide pedestrian access to lobbies, courts, open spaces and parking facilities. These pedestrian connections, intimate in scale, will add to the overall architectural quality and expand retail opportunities by providing side entrances and outdoor space for restaurants.

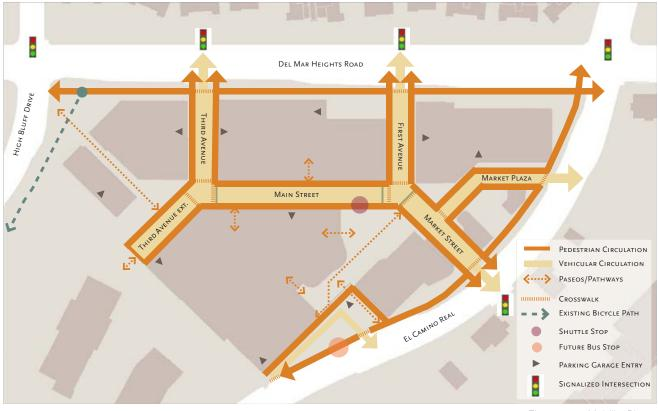


Figure. 3.1a Mobility Plan

## 3.1 PEDESTRIAN CIRCULATION

- 3.1-1 Provide direct and multiple sidewalk connections to neighboring projects, and to the community at large (refer to ME-C.3 of General Plan).
- 3.1-2 Improve walkability through the use of pedestrian-oriented design elements such as curb ramps, marked crosswalks, onstreet parking, lighting, trees and benches (refer to Table ME-1 of General Plan).
- 3.1-3 Locate sidewalks and paseos where motorists can anticipate pedestrians and react accordingly. Design these elements to give the pedestrian a full view of oncoming vehicles.
- 3.1-4 Provide convenient, safe, well-marked and attractive pedestrian connections (refer to Table ME-1 of General Plan). Delineate pedestrian walkways that cross vehicular paths by a change in pavement texture, pattern or color to maximize pedestrian safety (refer to General Plan Policies UD-C.6e).
- 3.1-5 Design building entries using architectural or landscape elements to make destinations clear to pedestrians.
  See Design Guidelines for specific recommendations (refer to General Plan Policies UD-A.6).

### 3.2 VEHICULAR CIRCULATION

#### Discussion

Streets are an important aspect of the organizing structure and "connective tissue" of our communities. In addition to their role as transportation corridors, they are also vital public spaces that provide a strong sense of place and orientation. The private driveway system for One Paseo is organized as an interconnected network of drives that offer continuous, multiple routes to destinations to facilitate vehicular and non-vehicular mobility. The planning area will be accessible through a combination of identifiable entry points and convenient and direct connections to parking facilities. Clearly visible routes and visual clues will make the project easy to navigate. Controlled speeds will be enforced and facilitated through enhanced crossing opportunities, traffic calming elements, and way-finding signage.

A hierarchy of private driveways have been developed to maintain a high quality street environment and offer a variety of street types – from the most important to the pedestrian and those which provide parking and service access. The Precise Plan Amendment generically uses the term "street" to describe vehicular circulation. It should be noted that private internal driveways within One Paseo are not classified as streets by the City of San Diego Street Design Manual.

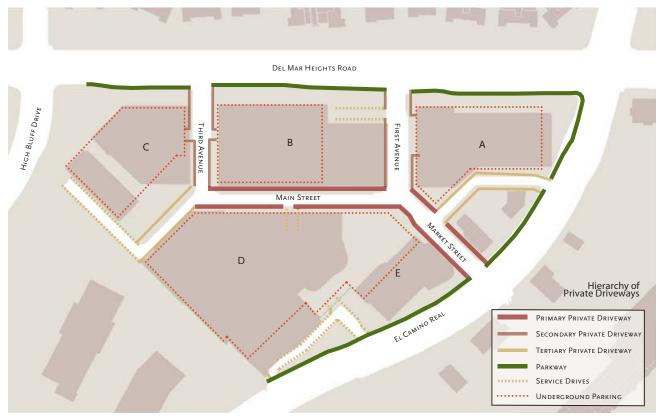


Figure. 3.2a Private Driveway Hierarchy

# 3.2 VEHICULAR CIRCULATION (CONTINUED)

- 3.2-1 Plan the Private Driveway system to connect to the perimeter public street system, providing multiple direct connections to and between local destinations (refer to General Plan Policies ME-C.3).
- 3.2-2 Minimize the number of curb cuts and access points onto private drives for increased vehicular and pedestrian safety in accordance with the City of San Diego Street Design Manual.
- 3.2-3 Utilize traffic calming techniques such as, street-side plantings, neckdowns and curbed islands, to reduce vehicle speeds and discourage short-cutting traffic (refer to the City of San Diego Street Design Manual and General Plan Policies ME-C.5).
- 3.2-4 Separate service drives from internal walkways, parking areas or other pedestrian areas by landscaped islands and/or grade changes.

#### 3.2 VEHICULAR CIRCULATION (CONTINUED)

# Main Street

Main Street ties the plan together into one cohesive whole. Located at the center of the project, oriented east to west, Main Street will connect to all secondary drives. Incorporating a gradual slope, Main Street spans two blocks, and lies adjacent to the main plaza on the south side.

### Characteristics

- Curb-to-curb: 52'
- Building-to-building: 89' (varies)
- Number of lanes: 3 (varies)
- On-street parking: yes

#### Design Character

 Adjacent land use: office/retail/residential/ civic/hotel

· Median: portion



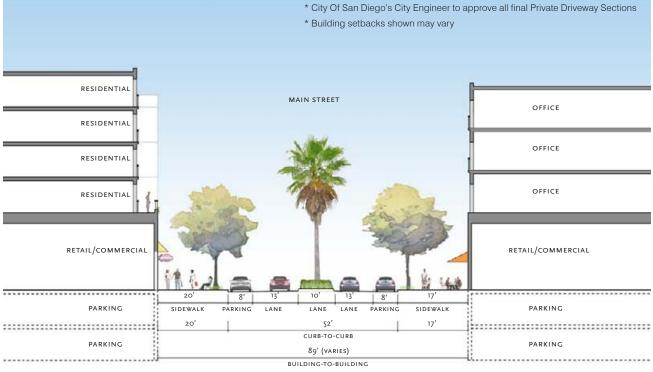


Figure 3.2b - Private Driveway Section at Main Street

# Market Street

Market Street will be one of three project entries into the site. As this entry is directly across from Del Mar Highlands Town Center, Market Street will become the front door for the project off of El Camino Real.

# Characteristics

- Curb-to-curb: 54'
- Building-to-building: 108' (varies)
- Number of lanes: 4
- On-street parking: no

# **Design Character**

- Adjacent land use: office/retail
- Median: yes/ width varies





Figure 3.2c - Private Driveway Section at Market Street

A MAIN STREET FOR CARMEL VALLEY | 43

#### 3.2 VEHICULAR CIRCULATION (CONTINUED)

# First Avenue

One of two drives off of Del Mar Heights Road, First Avenue ties in to the east end of Main Street, terminating at the main plaza and end of Market Street. Entrance drives to parking structures for both Blocks A and B occur along First Avenue.

#### Characteristics

- Curb-to-curb: 64' (varies)
- Building-to-building: 102' (varies)
- Number of lanes: 5
- On-street parking: no

### Design Character

- Adjacent land use: retail/residential/hotel
- Median: portion / width varies



. . . . . . . . .

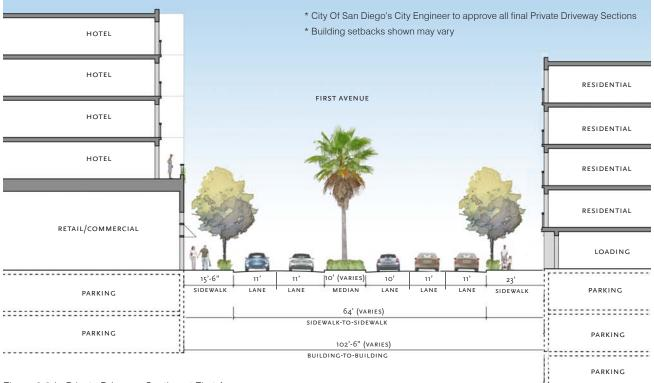


Figure 3.2d - Private Driveway Section at First Avenue

# Third Avenue

The second of two streets off of Del Mar Heights Road, Third Avenue ties into the west end of Main Street, terminating at Block D. Entrance drives to parking structures for both Blocks B and C occur along Third Avenue.

## Characteristics

- Curb-to-curb: 42' (varies)
- Building-to-building: 102' (varies)
- Number of lanes: 3
- On-street parking: no

# Design Character

- Adjacent land use: retail/residential
- Median: yes / width varies



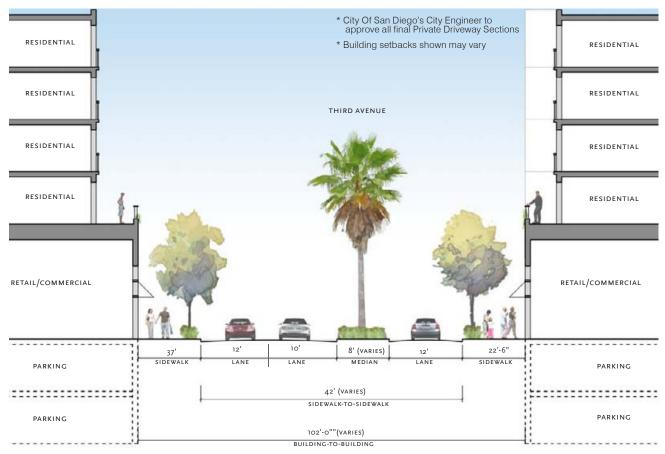


Figure 3.2e - Private Driveway Section at Third Avenue

### 3.3 PARKING MANAGEMENT

#### Discussion

Adequate parking is essential to the success of both commercial and residential land uses. Improperly handled, it can have a negative impact on the pedestrian-friendly environment that the precise plan promotes. A "park once" policy will be a guiding principle, with shared parking strategies to maximize joint use of structures and ensure high parking efficiency throughout weekdays, evenings and weekends. In addition to multiple parking structures throughout the project, on-street parking will be provided for the length of Main Street to create an effective buffer separating pedestrians on the sidewalk from motor vehicle traffic on the adjacent roadway. Surface parking shall orient in a way that reduces its visual and environmental impact.

- 3.3-1 Incorporate the use of shared parking throughout One Paseo to reduce the overall area of pavement and increase parking efficiencies.
- 3.3-2 A shared parking study shall be approved for One Paseo concurrent with the Site Development Permit. This study shall consider all proposed development on the entire site and establish parking requirements for One Paseo. As described in Chapter Seven, projects after the first phase will be evaluated for compliance with the approved parking study.
- 3.3-3 Break up surface parking with planting areas featuring canopy trees to reduce glare and provide shade.
- 3.3-4 Surface parking should be located to the rear or sides of buildings.
- 3.3-5 Provide accessible spaces in compliance with the requirements of Federal Law. Accessible spaces required by this law shall count toward fulfilling on-site parking requirements.
- 3.3-6 Phase parking lots as needed to meet demand, rather than to meet the maximum possible need from the outset.
- 3.3-7 Allow interim surface parking in order to make temporary use of lands that are not under development. This interim parking can also be used for and during construction.

# 3.4 BICYCLE CIRCULATION

### Discussion

The bicycle is an important means of transportation. As an alternative to the automobile, a well planned bicycle network can promote a low-cost, quiet, non-polluting, and healthy mode of transportation. The project's vision aims to provide a safe and convenient bicycle route network that encourages bicycle use and provides ample amenities for cyclists.



Figure 3.4a - Bicycle Circulation Type Designation

# **Bikeway** Definitions

Class II Bike Lane: These facilities are often referred to as bike lanes. Bike lanes provide a striped and stenciled lane for one-way travel on a street or highway. When properly designed, bike lanes help improve the visibility of bicyclists.

Class III Bike Route: Generally referred to as a bike route, it provides for shared use with pedestrian or motor vehicle traffic and is identified only by signing. This is recommended when there is enough right-of-way for bicyclists and motorists to safely pass.

- 3.4-1 Provide adequate and easilyaccessible bicycle parking in buildings, in open spaces, and along streets and shared pathways.
- 3.4-2 Place bicycle parking in preferential locations closest to street.
- 3.4-3 Locate bicycle parking in visible, active, and well lit areas near building entries, convenient to primary bicycling access, and not encroaching on pedestrian walkways. If possible, locate racks where parked bicycles are visible from the inside of adjacent buildings.
- 3.4-4 Provide a bicycle network with continuous direct routes and convenient connections between destinations on and off-site.

# 3.5 TRANSIT

## Discussion

A primary strategy of the General Plan is to reduce dependence on the automobile in order to achieve multiple and inter-related goals including: increasing mobility, preserving and enhancing neighborhood character, improving air quality, reducing paved surfaces, and fostering compact development and a more walkable village. The SANDAG 2050 Regional Transportation Plan includes a peak hour rapid bus route 473 which links Oceanside to UTC via Highway 101 Coastal Communities and Carmel Valley.

- 3.5-1 Provide a convenient transit stop that is accessible to pedestrians and bicyclists.
- 3.5-2 Provide a shuttle stop, where appropriate, to encourage the connecting of transit stops with job locations, and commercial uses.
- 3.5-3 Provide an attractively designed transit stop adjacent to active uses, recognizable by the public, and reflects the desired village character.
- 3.5-4 Locate a transit stop and any facilities in areas that facilitate transit ridership.

# 3.6 TRANSPORTATION DEMAND MANAGEMENT

#### Discussion

Transportation Demand Management, called "TDM" for short, is a strategy designed to reduce traffic impacts by limiting traffic during the morning and evening peak hours of the day. Since most commuting and congestion occur during peak hours, TDM seeks to shift commuters to transportation modes other than cars as well as eliminate peak hour trips by encouraging commuting in non-peak periods, or eliminating the need to travel by providing commercial support uses on-site. Figure 3.1a(p.46) shows the proposed pedestrian routes through One Paseo.

- 3.6-1 Incorporate rideshare programs to encourage alternative transportation programs and/or public transit available in the area. Bike racks will be provided to visitors and residents of the project to encourage bicycling.
- 3.6-2 Actively solicit an operator for a bicycle transit center which could include a number of services such as bicycle sales, rental and loans, repairs, personal lockers and rest stop, recharging station, accessory sales and information about bicycling and transit opportunities.
- 3.6-3 Incorporate a shuttle stop on-site as shown on Figure 3.1a Mobilty Plan.
- 3.6-4 Other TDM measures which One Paseo shall incorporate include the following:
  - A TDM association / coordinator for the tenants of One Paseo.
  - Priority parking spaces for carpoolers.
  - Informational newsletters to residents and tenants discussing Ride Link and other tools for carpooling, bicycling, and alternative modes of transportation.

# CHAPTER FOUR DESIGN GUIDELINES

# OVERALL DESIGN PHILOSOPHY & CONSIDERATIONS

Character Site Planning Building Massing and Scale

# DESIGN STANDARDS—ORGANIZING ELEMENTS


Main Street Plazas Paseos

# DESIGN STANDARDS—LAND USES

Retail/Commercial Visitor Accommodations Multi-Family Residential Office

# DESIGN STANDARDS—ADDITIONAL ELEMENTS

Figure 4.0a - Character Sketch at One Paseo looking out over the plaza. de fin ante



# INTRODUCTION

The following guidelines outline the overall design philosophy and development concepts of One Paseo, which are reinforced through specific standards. These development standards will ensure the design meets the overall goals.

The purpose of the design guidelines is to promote a quality environment that is sustainable, pedestrian-friendly and aesthetically pleasing, that is consistent with the vision of the City of San Diego and the Carmel Valley Community Plan. The quality of this environment depends on these elements contained in the following pages to be coordinated throughout the precise plan amendment area.

# Goals

- Usable, active, and thriving public spaces, surrounded by a diverse mix of uses.
- Designs that create and enhance a sense of identity and place.
- Innovative and context-sensitive design solutions that lay a framework of sustainability that will endure for the life of the project.
- Meet the objectives of the precise plan amendment while being responsive to characteristics of the site, the design influences of the region, and the surrounding context.
- Buildings of superior architectural, visual interest and quality, while recognizing the need for a balance between form and function.

# 4.1 OVERALL DESIGN PHILOSOPHY & CONSIDERATIONS

# CHARACTER

## Discussion

The design intent is to produce an ensemble of buildings and spaces that reflect the culture and climate of southern California. Buildings shall be designed to provide human scale, interest and variety, while maintaining an overall sense of relationship with adjoining or nearby buildings. Buildings should incorporate innovative and context-sensitive design solutions that will endure for the life of the project and improve the overall quality of life for the entire community.



Design buildings that recognize the internal organization and divisions of a building, in this case, office above retail.

Figure 4.1a - Character Sketch at One Paseo showing a variety of styles and variation in building forms.

# "...establish a unified character while allowing for individual architectural expression..."

- 4.1-1 Design buildings specifically for the overall context and the character of the project. "Iconic" building design may be allowed in certain locations, if the overall architectural consistency of the project is not significantly diminished in character.
- 4.1-2 The design character of an individual building should be compatible with its neighbors, but also include other features or characteristics that are different (refer to General Plan Policies UD-C.3).
- 4.1-3 Design buildings that recognize the internal organization and divisions of a building. Integrate an expression of architectural or structural modules.
- 4.1-4 Promote architectural creativity by employing a variety of styles. Structures should incorporate:
  - a. Variation in building form such as recessed or projecting bays and/or offsetting planes.
  - b. Variations of material, details, surface relief, color, and texture.
  - c. Long-lasting, low maintenance materials such as metal, glass, stone, brick, plaster and/or concrete.

# 4.1 OVERALL DESIGN PHILOSOPHY AND CONSIDERATIONS

# SITE PLANNING

# Discussion

Creating the type of environment where it's easy for people to walk between destinations requires the careful placement of land uses. The location and "footprint" of an individual structure that contains either single or multiple uses and the relationship with nearby buildings, open space, and properties are critical to the overall character and vitality of any project. In addition, appropriate site planning can de-emphasize the vehicle, creating a safe pedestrian environment without ignoring the required needs of vehicular traffic.



Figure 4.1b - Illustrative Site Plan at One Paseo showing various focal points that shall be emphasized through building expression and landscape elements.

# "... creates a safer pedestrian environment and stresses the importance of the public realm..."

- 4.1-5 Encourage a mix of uses to be clustered in order to develop a stronger sense of place and to provide a more sustainable development pattern (refer to General Plan Policies UD-C.1).
- 4.1-6 Cluster stores to create nodes of activity, such as around plazas, and along continuous street fronts.
- 4.1-7 Provide both vertical (stacked) and horizontal (side-by- side) mixed-use development.
- 4.1-8 Orient building façades and entries towards the street, or toward a plaza or pedestrian way that directly leads to a street.
- 4.1-9 Focal points such as buildings, building features, and landscaping should be provided at all intersections of both private and public roads to identify the end of the road and create a visual attraction (refer to figure 4.1b).
- 4.1-10 Provide well-defined pedestrian walkways from parking areas and link sidewalks throughout the site (refer to General Plan Policies UD-A.5j).
- 4.1-11 Allow for a site plan that is capable of being phased.

- 4.1-12 Provide attractive design features at the terminus of important streets or view corridors (refer to figure 4.1b).
- 4.1-13 Garage, service, and driveway entries shall not be located at the terminus of an important street or view corridor.
- 4.1-14 Encourage site planning that places parking within the block and wrapped with buildings to minimize the impact on the public realm (refer to 4.4-25).
- 4.1-15 Encourage the use of underground or above-ground parking structures, rather than surface parking lots, to reduce land area devoted to parking (refer to General Plan Policies UD-A.11).

# 4.1 OVERALL DESIGN PHILOSOPHY AND CONSIDERATIONS

# SITE PLANNING (CONTINUED)

#### Policies and Objectives, continued

- 4.1-16 Locate buildings as to help breakup or mitigate building mass and include architectural scaling elements.
- 4.1-17 Provide a pedestrian friendly site design with opportunities for courtyards, plazas, outdoor dining and landscaped pathways that promote safe and convenient pedestrian movement.
- 4.1-18 Ensure that buildings line a street at or near the street edge, with the exception of creating public open space.
- 4.1-19 Design of all street activating uses on building fronts shall be in compliance with the CVPD-MC zone. Street Activating Uses are those open to the public including shops, restaurants, lobbies, and other service activities that move goods and people in and out of the building. A more complete list may be found in the CVPD-MC zone.

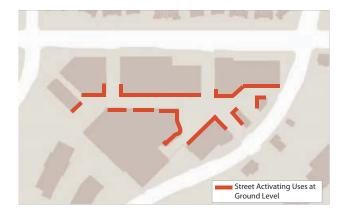


Figure 4.1c -Site Plan at One Paseo showing street activating uses at the ground level.

#### DESIGN GUIDELINES

### 4.1 OVERALL DESIGN PHILOSOPHY AND CONSIDERATIONS

# **BUILDING MASSING AND SCALE**

# Discussion

Vertically integrated mixed-use buildings create a more compact, walkable, pedestrian friendly environment resulting in taller buildings, which need to be addressed through thoughtful massing, articulation and the use of architectural scaling elements. The massing of a building has a significant impact on how the size of that building is perceived by a person at the ground level. Therefore, adequate and proper massing of buildings will be critical to achieving a successful pedestrian environment at One Paseo.



Figure 4.1d - Conceptual Elevation at One Paseo showing the vertical integration of retail and housing on Block A.

# "... is critical to achieving a successful pedestrian environment."

- 4.1-20 Encourage designs that are sensitive to the scale, form, rhythm, proportions, and materials proximate to commercial areas and residential neighborhoods that have a well established, and distinctive character (refer to General Plan Policies UD-A.5b).
- 4.1-21 Incorporate focal points at the building corner for buildings at street intersections to accentuate the building's prominent location (refer to figure 1.14a Organizing Concepts and figure 4.1b).
- 4.1-22 Introduce elements at primary building façades that provide a change in plane and create interest through the interplay of light and shadow (refer to General Plan Policies UD-A.5f):
  - a. recessed entries and doors
  - b. projecting sills
  - c. recessed or projecting balconies
  - d. projecting pilasters, columns, bays
- 4.1-23 Break up large buildings into smaller masses, reducing the building's apparent bulk, forming a more interesting and varied street wall (refer to General Plan Policies UD-C.4e).
  - Maintain consistent massing and perceived building height at the street level, regardless of the overall bulk or height of the building (refer to figure 4.1d).

- b. Façades will be broken up with offsets, fenestration and other articulations to avoid long unbroken walls, while incorporating where feasible a variety of window types and patterns to break up building mass (refer to figure 4.1d).
- c. Use color variation to break up the mass of a building and provide visual interest.
- 4.1-24 Establish scale relationships between taller buildings adjacent to lower buildings through methods such as:
  - a. Compatible horizontal alignment of architectural features and fenestration.
  - b. Height and form transitions from one building to another.



Figure 4.1e - Maintain consistent massing and perceived building height at the street level, and break up long unbroken façades with offsets and articulations.

#### 4.2 DESIGN STANDARDS—ORGANIZING ELEMENTS

# MAIN STREET

#### Discussion

Main Streets are defined by their activity, pedestrian oriented features, and the dialogue between the streetscape and the buildings that front them. If designed well, a Main Street can help create a center for a neighborhood, providing a place not only to shop, but also a place to meet friends and gather as a community. The following policies and objectives will provide the necessary guidance to ultimately achieve these goals.



Figure 4.2a - Character Sketch at One Paseo showing a multitude of land uses, public open spaces, and a Main Street environment.

Ground floor façade shall include transparent materials to allow pedestrians to view activities inside a building

# "... is a place to meet friends and gather as a community."

- 4.2-1 Design of all activating uses on building fronts facing Main Street shall be in compliance with the CVPD-MC zone.
- 4.2-2 Provide ample outdoor space for dining where restaurants and cafes exist along Main Street (refer to General Plan Policies UD-C.7c)
- 4.2-3 Ensure all primary building pedestrian entrances and storefront windows open and face onto Main Street (refer to General Plan Policies UD-C.4).
- 4.2-4 Encourage canopies, awnings, building overhangs and other shading means along portions of building fronts facing Main Street to provide shelter from the elements.
- 4.2-5 Provide, where functionally appropriate, at least 60% of the ground floor façade facing Main Street shall be made of transparent materials to allow pedestrians to view activities inside the buildings.
- 4.2-6 Clear glass shall be used for all retail glazing. Lightly tinted and/or glass with low coefficients of reflectivity shall be limited.

- 4.2-7 Ensure that a significant portion of the façade facing Main Street (not including windows and doors) be composed of high quality materials (refer to General Plan Policies UD-A.5d).
- 4.2-8 Brick, stone, architectural precast, glass, durable synthetic materials such as GRFP or metal panels are encouraged to be used along Main Street, particularly at the pedestrian level.
- 4.2-9 Encourage outdoor seating for dining along Main Street to keep the public realm active.
  - Provide ample outdoor space for dining where restaurants and cafes exist along Main Street (refer to General Plan Policies UD-C.7c).
  - b. Ensure that outdoor eating spaces do not create barriers or conflicts with pedestrian circulation.

#### 4.2 DESIGN STANDARDS—ORGANIZING ELEMENTS

# **PLAZAS**

#### Discussion

Plazas are encouraged to emphasize a pedestrianfriendly environment by creating locations within the development that allow for people to gather. These public outdoor spaces establish a sense of place and identity, and provide space for participating in public life. Plazas within One Paseo shall range from .09 acres to .7 acres.



Articulate plaza edges with buildings, benches,

Figure 4.2b - Character Sketch at One Paseo showing the main plaza space with a variety of landscape elements and buildings that form a sense of enclosure.

Space for outdoor seating along buildings fronting the plaza.

# "... provide space for participating in public life."

- 4.2-10 Design public open spaces and plazas with particular attention to security, a sense of containment, solar exposure, and relationship to neighboring uses and circulation patterns (refer to General Plan Policies UD-E.1).
- 4.2-11 Provide ample lighting to pedestrian paths, plazas and public open spaces with pedestrian-scaled fixtures with warm lighting.
- 4.2-12 Integrate plazas where appropriate along the Main Street corridor axis in highly visible locations to encourage use and discourage unwanted activity.
- 4.2-13 Locate the plaza in an area that recieves exposure to the sun. Building walls facing a plaza should be occupied by retail uses, street vendors, or other Street Activating Uses (refer to figure 4.1c).
- 4.2-14 Articulate plaza edges (buildings, benches, landscaping, etc.) where feasible to provide visual interest and additional seating along the edges of the plaza where people may linger out of the traffic flow.
- 4.2-15 Provide ample space for outdoor seating along buildings fronting the plaza, and also within the greater space itself.

- 4.2-16 Design plazas to accommodate a range of desired activities such as sitting, eating, strolling, gathering, entertainment, and festivals.
- 4.2-17 Accommodate space in the plaza for various moveable retail merchandising units such as carts, kiosks, and stands.



Figure 4.2c - An example of providing space in plaza areas for various moveable retail merchandising units.

#### 4.2 DESIGN STANDARDS—ORGANIZING ELEMENTS

# PASEOS

### Discussion

Paseos are pedestrian passageways that improve connections to the overall pedestrian network. Walkability is achieved by breaking large blocks with a network of paseos that connect the street system, courtyards, and plazas, while providing a comfortable, visually interesting, and secured environment. They can expand retail opportunities by allowing side entrances to commercial spaces, and by providing outdoor space for restaurants and cafes (refer to General Plan Policies UD-C.6d).



Figure 4.2d - Conceptual Plan of a Paseo

# "... improve connections to the overall pedestrian network."

- 4.2-18 Keep paseos publiclyaccessible and not gated.
- 4.2-19 Illuminate paseos with nighttime lighting, and ensure the paseo has clear visibility (without hidden corners or hiding areas) so as to be safe for pedestrians at all hours.
- 4.2-20 Provide trees, landscaping, street furniture, and pedestrian lighting to create a sidewalk environment along the length of the paseo.
- 4.2-21 Integrate wayfinding graphics as a part of provided amenities and as unique elements to enhance the pedestrian experience.
- 4.2-22 No vehicular access shall be permitted within paseos, except limited loading and occasional POA maintenance activities.



Figure 4.2e - An example of a paseo leading out from a parking garage that incorporates landscape elements to create a sidewalk environment.

#### 4.3 DESIGN STANDARDS—LAND USES

# **RETAIL/COMMERCIAL**

### Discussion

The existence of commercially viable retail is an essential part of a walkable, healthy, and active community. Retail should be designed with the pedestrian scale and experience in mind in order to create places where people want to linger and spend time.



Figure 4.3a - Precedent Photos

# Retail Typologies

It will be important to provide a variety of retail typologies that can house the necessary tenants to make the development successful. Therefore, a variety of retail types will be incorporated into the overall development.

#### Vertically-Integrated Retail

A vertical mixed-use project integrates at least two essential uses: retail, residential, and/or office, by stacking. By combining commercial and residential uses, residents and workers can benefit from the proximity of retail services, as well as offering a compact and sustainable development model.

#### Stand-Alone Retail

The stand-alone retail component offers a variety in product type which may in some cases appeal to certain types of tenants which prefer not to have other uses stacked above. By providing this typology, it allows a broader scope of retail tenants.

# Kiosk Retail / Pushcarts

A kiosk is a free-standing structure that affords smaller outfit retailers to display and sell products, while contributing to the overall public realm along sidewalks and plazas. Pushcarts are wheeled, non-motorized vehicles used by vendors for selling food and beverages, and/ or other products and services.

# "... is an essential part of a walkable, healthy and active community."

- 4.3-1 Provide storefronts which have ample amount of transparency in order to foster a visual relationship between the sidewalk and the retail uses inside.
  - Dark tinted, reflective or opaque glazing is discouraged for any required wall opening along street level façades.
  - Where functionally appropriate, at least 60% of the ground floor, street facing façade shall be made of transparent materials.
- 4.3-2 Design building piers at the retail base to be of the minimum widths necessary to aesthetically support the "visual weight" of the building façade above.
- 4.3-3 Encourage retail frontages to express a distinct image, engaging the customer and contributing to place making.
- 4.3-4 Discourage themed building ensembles.
- 4.3-5 Design retail space with flexibility to adapt to market changes over time.
- 4.3-6 The primary entrance to each street-level tenant space that has its frontage along a street shall be provided from that street.

- 4.3-7 The primary entrance to each street-level tenant that does not have its frontage along the street shall be provided from a pedestrian paseo, or plaza, which ultimately connects to the street.
- 4.3-8 Encourage the design of awnings and canopies above storefronts to be constructed of high quality, durable, fade resistant, and fire retardant materials.
- 4.3-9 Awnings and canopies should respond to the level of solar exposure the storefronts and façades receive.
- 4.3-10 Stand-alone retail should be limited to those areas designated on the Land Use Plan under Retail & Commercial Sales, outside of the mixed-use classification.
- 4.3-11 Parking for stand-alone retail shall comply with the One Paseo Shared Parking Plan.
- 4.3-12 Encourage the use of pushcarts and kiosks within plazas or other areas which attract pedestrians and generate activity.
- 4.3-13 Locate kiosks at key locations along sidewalks and within plazas areas. Kiosk design should be consistent with the architectural character of the development and other site furnishings.

4.3 DESIGN STANDARDS—LAND USES

# **VISITOR ACCOMMODATIONS**

### Discussion

The hotel component of this mixed-use community can create an opportunity for the visitor, whether for business or leisure, to experience a walkable environment which offers amenities such as food and entertainment. The transient nature of hotel guests provides another dimension to the varied demographics of this mixed-use community.



Figure 4.3b - Example of a hotel integrated into a Main Street environment.

# "... creates the opportunity for the occasional visitor to add to the community fabric."

- 4.3-14 Design the corner massing of the hotel as a focal point.
- 4.3-15 Locate the entrance of the hotel to be visible from Del Mar Heights Road.
- 4.3-16 Create flexibility so the corner retail use may include a restaurant associated with the hotel, further enhancing the integration into One Paseo.
- 4.3-17 Utilize the regularity of the room module of the hotel to provide for a simple backdrop statement on Main Street.
  - a. Accentuate the corner with a more varied fenestration emphasizing the prominence of the location.
  - b. Canopies and awnings shall play an important role in animating the façade at both the retail, or ground floor level, as well as at cornice or parapet locations.

4.3 DESIGN STANDARDS—LAND USES

# **MULTI-FAMILY RESIDENTIAL**

#### Discussion

The residential component of a mixed-use community creates a unique vitality throughout the day by linking residents to shopping, working and entertainment opportunities. Vertical and horizontal proximity integrates these essential uses supporting a convenient, pedestrian friendly and livable environment. Ultimately, the intent is to energize the community with a variety of demographics by providing a choice in housing types that are essential in creating a vibrant social fabric.



Figure 4.3c - Conceptual Elevation at One Paseo on Block B facing Main Street

## Residential Typologies

One Paseo will offer a variety of housing choices for the different lifestyle and demographic needs of residents. The following are examples of housing types that are envisioned to be part of the overall community.

#### Multi-Family Housing (Low-Rise)

The low-rise housing type will be 3 and 4 stories of housing above ground-floor retail and parking. This housing type will consist of stacked flats and/or townhomes with a likely mix of studio, one, two and three bedroom units.

#### Multi-Family Housing (Mid-Rise)

The mid-rise housing type will be 5-10 stories and will attract a different demographic than the low-rise housing, creating more social and economic diversity within the community. This building typology typically supports stacked flats with variations at the top one or two floors for larger penthouse units and may include other resident amenities such as concierge service.

# "...provides the critical mass needed to sustain a vibrant environment"

- 4.3-18 Create variation in the overall building massing with vertical and horizontal plane breaks to provide a village character.
- 4.3-19 Articulate dominant building corners to define vistas, mark gateways or provide visual interest at block edges. The massing that defines Main Street shall respect the street wall, helping to define the outdoor room that will be Main Street.
- 4.3-20 Locate residential building lobbies along Main Street or as close as possible on one of the internal streets feeding Main Street.
- 4.3-21 Provide a hierarchy of public and private open space to allow residents to experience the outdoor environment in a variety of ways. Private balconies, resident oriented courtyards and street, or public park-like space provides the integrated usable open space necessary for quality of life in a residential community.
- 4.3-22 Create interest within the façade openings by varying window types, sizes and operation. Romeo and Juliette balconies are encouraged along Main Street to help reinforce the urban edge, or street wall, while traditional balconies would likely be employed along the Del Mar Heights frontage, paying respect to the existing residential fabric to the north.

- 4.3-23 The multi-family residential that faces Del Mar Heights Road shall include the following provisions:
  - Provide a generous landscaped buffer from the street to mitigate noise impact and to minimize the visual effects of height, mass and bulk.
  - Exposed structured parking shall be architecturally integrated into the overall building to minimize the negative visual impacts.
  - c. To blend more closely with the adjacent residential neighborhood, design building masses with sufficient articulation to break up larger building volumes to promote a smaller, more human scale environment.



Figure 4.3d - Example of Multi-Family Residential over ground floor retail, using a variety of window types, balconies, and horizontal and vertical plane breaks to help create a village character.

#### 4.3 DESIGN STANDARDS—LAND USES

# OFFICE

#### Discussion

The inclusion of commercial office space is an important component of a vibrant mixed-use community that will support employment and promote diverse economic activity. Flexible office space will encourage regional office tenants including those in professional services, business, and finance industries to locate to One Paseo. Commercial office buildings will be integrated into the overall development and office tenants and visitors will have the opportunity to enjoy the live, work, dine, and shop amenities all within a comfortable walking distance.



Figure 4.3e - Character Sketch at One Paseo showing two office buildings framing the Main plaza space.



Figure 4.3d - Character Sketch at One Paseo showing the Main Street office component.

# Office Typologies

It will be important to provide a variety of office space that will appeal to a diverse range of tenants to make the development successful.

# **Professional Office**

Smaller tenants at One Paseo may select officeover-retail locations along Main Street, providing employees with convenient access to a vibrant street environment.

#### Corporate Office

Tenants looking for Class A corporate office space may include organizations looking to occupy a single floor or several floors typically located in a larger building.

# "... an important component of a vibrant mixed-use community that will create jobs

# and promote diverse economic activity."

- 4.3-24 Provide at least one well-defined primary pedestrian entrance for office use from the sidewalk or from a forecourt with direct access to a public sidewalk. Additional pedestrian entrances at other ground level plazas, paseos, and other amenities are encouraged.
- 4.3-25 Locate building entrances so they are readily identifiable and distinguished from other retail storefront or restaurant entrances. Building entrances may be differentiated through the use of architectural canopies, lighting, and special materials
- 4.3-26 Design building façades to reinforce a sense of quality and permanence. The material palette may include a variety of materials including stone, architectural precast, concrete, glass curtain wall, and metal panel.
- 4.3-27 Discourage uninterrupted windowless walls facing sidewalks or other public spaces. Where they are functionally necessary, they should be treated with visually interesting architectural relief and material texture, shallow visual display windows, or vertical landscaping.

- 4.3-28 Incorporate plane offsets, recesses, balconies, and projections to continuous long façades to reduce the appearance of massiveness or uniformity.
- 4.3-29 Attention should be paid to all sides of the structure that will be visible, acknowledging both sightlines from the street and public spaces as well as the viewshed of surrounding residential areas. Rear façades, where they exist, should be as well detailed and visually interesting as the front elevation.
- 4.3-30 Design the tops of buildings to be visually appealing and relate to overall building massing. Changes in actual or apparent building height are encouraged and may be reinforced through the use of setback or use of alternate materials.
- 4.3-31 Encourage horizontal variation and incorporation of shadow relief to provide visual interest across façades.

### 4.4 DESIGN STANDARDS—ADDITIONAL ELEMENTS

# **BUILDING ENTRIES**

### Discussion

Building entries enhance the scale, activity, and function of building façades along the sidewalks and plazas of One Paseo. Multiple external, street oriented entries to ground floor pedestrian-active uses provide convenience and circulation along the street.



Figure 4.4a - Precedent Photo

- 4.4.1 Building entries shall be located in a manner in which they activate the streetscape (refer to General Plan Policies UD-C.4a).
- 4.4.2 Entries should be prominent features of the base. Entries should be different from the standard building bay through articulation, elaboration and materials.
- 4.4-3 Entries shall be protected from the elements, with canopies, arcades, recesses, or roof overhangs.
- 4.4-4 Mixed-use buildings should have separate street entries for residential and commercial uses.
- 4.4-5 De-emphasize service entry courts and design them to be minimally visible by pedestrians.
- 4.4-6 Service access for buildings shall be located out of sight from the primary building entry.

# **ROOF TREATMENT**

# Discussion

A visually appealing roof can make a positive contribution to the streetscape and skyline, as well as provide screening and noise mitigation of rooftop mechanical equipment.

- 4.4-7 Design roofs to be visually appealing when visible from public vantage points.
- 4.4-8 Vary the roof lines of large buildings to reduce their apparent mass and scale.
- 4.4-9 Rooftop building systems shall be incorporated in a manner that is consistent with the architectural character and composition of the building.
- 4.4-10 Mechanical, electrical and telecommunications systems should be screened from view of surrounding street, public open space and structures.
- 4.4-11 Equipment shall be made of durable, permanent materials that are compatible with the primary building materials.
- 4.4-12 Encourage reduction in heat island effect. High reflectance/low emissivity roofing is encouraged.

## 4.4 DESIGN STANDARDS—ADDITIONAL ELEMENTS

# PARKING FACILITIES

### Discussion

If properly designed and screened, parking facilities can make a positive contribution to the overall character and provide an attractive pedestrian environment. Parking facilities should be integrated into the overall site plan and designed in a consistent manner for efficient access and enhancement of the appearance of the site The design of parking facilities should receive special attention to ensure harmonious blending with adjacent buildings and public gathering spaces (refer to General Plan Policies UD-A.11).

- 4.4-13 Structured parking fronting Main Street shall be "wrapped" with commercial, office and/or residential except for parking entries and paseo connections.
- 4.4-14 Exposed structured parking façades shall include architectural and landscape elements that effectively screen vehicles, lighting, garage ceilings, and slab edges (refer to General Plan Policies UD-A.11e).
- 4.4-15 The design of the architectural screening layer shall complement the overall building design.

- 4.4-16 Visibility should be maximized for vehicles entering individual parking spaces, circulating within a parking facility and entering and exiting a parking facility.
- 4.4-17 Entrance drives to structured parking (including underground parking) should be located and designed to minimize interference with pedestrian movement.
- 4.4-18 Queuing spaces or queuing areas shall not interfere with parking spaces, parking aisles, loading areas, internal circulation or driveway access.
- 4.4-19 There should be a convenient, clear, safe and efficient internal circulation system within parking structures for both vehicular and pedestrian traffic including appropriate signage and placement of pedestrian circulation cores.
- 4.4-20 Structured parking fronting El Camino Real and Del Mar Heights Road shall be architecturally integrated into the overall building to minimize the negative visual impacts.

# SURFACE PARKING

# Discussion

The principal design objective for all surface parking is the provision of safe pedestrian and vehicular circulation, efficient layout, and minimal negative visual impacts on the public realm.

- 4.4-21 Provide continuous circulation throughout the parking area and avoid dead end driveways and turn around spaces where possible.
- 4.4-22 Surface parking should be split into smaller parking lots to reduce the size and visual impact of expansive parking areas and asphalt.
- 4.4-23 To mitigate visual impacts, surface parking lots of more than 100 spaces (unless considered temporary) shall be located at the rear or sides of buildings fronting Del Mar Heights Road and El Camino Real. Design of surface lots shall comply with City Landscape Regulations.
- 4.4-24 Pedestrian and automobile conflict should be minimized by incorporating a common pedestrian pathway through the parking lot.

### 4.4 DESIGN STANDARDS—ADDITIONAL ELEMENTS

# SIGNAGE

# Discussion

Signs will play an important role in creating the visual images for One Paseo and its tenants. Signs should make a positive contribution and complement the site's architecture, streets, and area in which they are located. One Paseo is a multi-use project consisting of commercial retail, office, and multi-family residential tenants. In an effort to culminate each use and establish a comprehensive family of signs within One Paseo, planned signs facing public right of ways shall refer to the Carmel Valley Signage Guidelines and Criteria adopted by the City of San Diego Planning Department and City Council in December 1990.

# Policies and Objectives

4.4-26 Refer to the Carmel Valley Sign Guidelines as the basis of planned signs at One Paseo in addition to General Plan Policies UD-A.14.

# LIGHTING

# Discussion

The use of light should be integrally designed as part of the built environment and should reflect a balance for the lighting needs with the contextual ambient light level of the surrounding area. Proper lighting at the pedestrian level, in terms of quality, placement, and sufficiency, can greatly enhance a nighttime experience as well as create a safe environment for pedestrians (refer to General Plan Policies UD-A.13).



Figure 4.4b - Example of street lighting that is appropriate to the style of architecture.

- 4.4-27 Lighting intensities should be controlled to assure that light spillage and glare are not directed at adjacent properties, neighboring areas, motorists, or the night sky.
- 4.4-28 Building lighting should be utilized to highlight special architectural features, building entries, and to illuminate sidewalk areas and paseos.
- 4.4-29 Sidewalk and paseo lighting shall be designed for an average illumination of one-foot candle horizontally and vertically, as measured six feet above ground, and shall maintain a uniformity ratio not to exceed 5:1 (Note: this data is in accordance with the Illumination Engineering Society of North America Handbook, Ninth Edition).
- 4.4-30 Lighting fixtures should be appropriate to the style of architecture or aesthetically concealed from view. Full cut-off fixtures and shielding shall be utilized to effectively control glare and light trespass (Refer to figure 4.4a).

### 4.4 DESIGN STANDARDS—ADDITIONAL ELEMENTS

# **SERVICE & OPERATIONS**

#### Discussion

Building service locations are important to individual building functions and to service circulation patterns to and through the project. Service, trash collection, equipment storage, utilities, and loading zones within One Paseo shall be carefully planned and sited where they will have the least visual and noise impact, while allowing for safe and convenient access.

- 4.4-31 Service areas (loading docks, refuse collection areas and similar facilities) which could be sources of odor, noise and smoke, or be visually objectionable, should not be located in highly traveled areas, and are encouraged to be located an acceptable distance from an incompatible use.
- 4.4-32 Whenever possible, service areas should be located away from public spaces and residential uses. Appropriate screening of the service areas includes: decorative walls, overhead latticework, berms landscaping and fencing.

- 4.4-33 Mechanical equipment and exposed utilities should be located on building roofs or within the building envelope whenever possible to preserve the public realm. These elements should be incorporated into the overall building design.
- 4.4-34 Intake louvers that are absolutely necessary for retail systems may be permitted if integrated with the sign band.
- 4.4-35 Exhaust louvers are prohibited along any portion of the façades facing Main Street.
- 4.4-36 All service docks and residential loading zones shall be internal to the building envelope, equipped with closable overhead doors and screened architecturally or with landscaping. Bays will be dimensioned so that, during use, trucks will not project into vehicular street space. Service bay sizes and quantities will adhere to local zoning ordinance requirements.
- 4.4-37 Consider Crime Prevention Through Environmental Design (CPTED) principles to enhance safety and security at One Paseo.

# **TRANSIT STOP**

## Discussion

The 2050 Regional Transportation Plan, which has been approved by the San Diego Association of Governments (SANDAG) will serve Carmel Valley in the future with Rapid Bus Transit service referenced as Route 473. Therefore, One Paseo shall incorporate a transit stop as part of the overall project. Transit stops provide patrons comfort and protection from the elements in the form of benches, schedule and route information. Integrating a transit stop into the streetscape as an attractive element will enhance the general awareness of transit by making it a more prominent visual element along the street.

- 4.4-38 Locate transit stop near activity zones.
- 4.4-39 Locate transit stop near major building entries and provide convenient pedestrian access between the transit stop and any building entries.
- 4.4-40 The transit stop shall be compatible with the overall streetscape, and have a standard theme to promote instant recognition.

# **CHAPTER FIVE**

# LANDSCAPE DESIGN GUIDELINES

LANDSCAPE DESIGN INTENT & OBJECTIVES

LANDSCAPE MASTER PLAN

LANDSCAPE COMPONENTS

PERIMETER CONDITIONS

PLAZAS

PRIVATE AMENITY SPACE

PRIVATE DRIVEWAYS

HARDSCAPE & STREET FURNISHINGS

IRRIGATION

MAINTENANCE





# INTRODUCTION

The landscape and hardscape design play a critical role in establishing the overall identity of the Community Village and visually distinguishing various areas within the property. When layered with architecture, landscape establishes the unique character of the outdoor spaces and guides their use. These outdoor spaces will serve as the community's "living rooms" -stages of various scales for different events, social encounters and life experiences. These guidelines provide an overall organization for the project's spaces and describes landscape's role in defining them. This section establishes a strong landscape vision and framework for the project that still allows for creative flexibility in design and plant material selection as the project develops over time. This incremental nature of project development and guided flexibility in landscape design and plant material selection will build a rich fabric of architecture and landscape that serve as Carmel Valley's Main Street for years to come.

# Goals

- Establish a landscape character on the perimeter that fits in well with the surrounding community.
- Use planting and/or berms to buffer incompatible views to adjacent roads, and soften the bulk and scale of the buildings on the perimeter.
- Make project entries well-articulated, and easily identified.
- Pedestrian spaces shall have shaded sidewalks, separated from the automobile by planted parkways.
- Main Street and other Private Driveways shall have retail activity orchestrated for pedestrian enjoyment, with comfortable seating, rich plantings and landscape art and/or graphics.
- Include landscape and hardscape in public plazas to accommodate gatherings and programmed events.

# 5.1 LANDSCAPE DESIGN INTENT AND OBJECTIVES

# Discussion

The precise plan amendment area has a diverse mixture of uses and activities for the benefit of the Carmel Valley community. Spaces that are well designed define the project's character and experiential quality.

The following landscape guidelines and plant list ensure a thematic character to different portions of the project, while allowing for the diversity that stimulates a mixed-use environment. The guidelines are intended to provide enough direction to inform landscape character and establish consistent themes while allowing flexibility in the selection of individual plant species. In the case of street trees, the list is more specific, while a general list of shrub, groundcover and vine species that may be used in all areas has been provided.

# Policies and Objectives

Complementing the outdoor spaces defined by building architecture, the landscape design approach will:

- 5.1-1 Weave the project into the fabric of the surrounding community through the use of familiar plant material and landscape design elements [UD-A.5]
- 5.1-2 Emphasize view corridors into the project from the surrounding community [UD-C.4 & C.6]

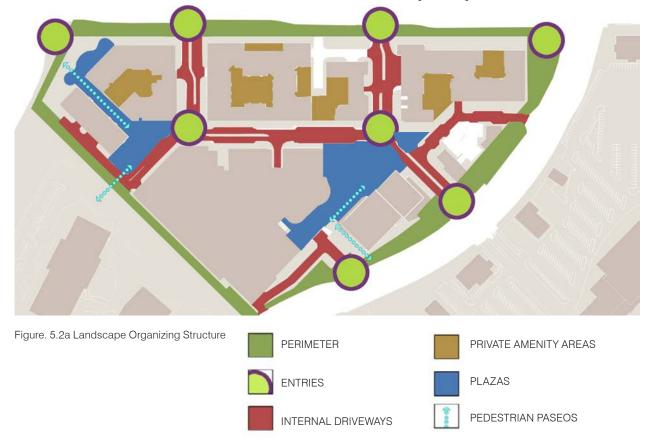
- 5.1-3 Aesthetically define and unify distinct areas within the project through the use of landscape layering [UD-A.8].
- 5.1-4 Have a framework for the landscape design of different portions of the project as they develop [UD-C.3].
- 5.1-5 Work in conjunction with the building architecture to create a unique sense of place in outdoor spaces [UD-C.3].
- 5.1-6 Define vehicular and pedestrian edges, corridors, and pathways and focus views toward key architectural features, and soften hard edges and the mass of the built environment [UD-A.5].
- 5.1-7 Provide shade for cars and pedestrians in open areas [ME-A.7 & UD-A.8 & C.7].
- 5.1-8 Use low-water use plants and waterconserving irrigation systems as a part of the project's sustainability techniques [UD-A.4 & A.8].

# 5.2 LANDSCAPE MASTER PLAN

### Discussion

The Landscape Master Plan is an organizing framework of landscape corridors, edges, and pedestrian spaces and their general treatments. In the next sections, areas are described in the order one would experience the project (from the perimeter inward). This plan depicts how the landscape defines the various spaces within the project as well as how the project relates to the broader community at its perimeter edges.

- 5.2-1 Promote a balance of formal internal streets with informal perimeter.
- 5.2-2 Allow for a rich display of striking accent plants as surprises within the project.
- 5.2-3 Public plazas, paseos and patios shall have paving up to a maximum of 85% to allow for gathering and events, but still have shade and rich plant diversity.
- 5.2-4 Encourage a minimum of 10% of gross site area to be designated for public space, such as plazas and paseos [UD-C.5].



# **5.3 LANDSCAPE COMPONENTS**

# Discussion

All landscape and irrigation shall conform to the requirements of the Carmel Valley Planned District Ordinance and the standards of the City of San Diego Land Development Manual and other applicable City and regional standards. See Appendix 8.1 for plant lists by area.

# Policies and Objectives

- 5.3-1 Screen unsightly utilities and waste/ recycling areas, wherever possible.
- 5.3-2 Achieve botanical diversity.
- 5.3-3 Achieve point and area requirements established for Private Driveways, Private Amenity Areas and Plazas, as well as areas and point requirements for the remaining yard, street yard and vehicular use areas, per Appendix 8.1.

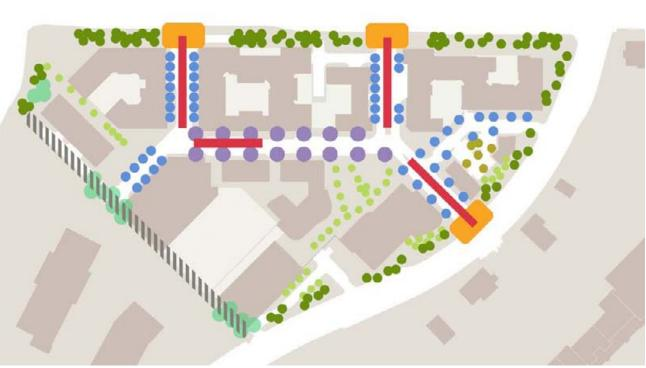


Figure. 5.3a Street Trees

TREE LEGEND



ENTRY ACCENTS





ONE PASEO IDENTITY TREES

INFORMAL PERIMETER CANOPY TREES





INTERNAL TREES AND ACCENTS

PARKING CANOPY TREES

# **5.4 PERIMETER CONDITIONS**

# Discussion

The project's perimeter is the place where the community fabric weaves into the proposed project landscape character. The design both blends with the surrounding public landscape and introduces the project architectural vocabulary at the key corners and entrances. The proposed plan implements key landscape design components envisioned in the Carmel Valley Employment Center, Unit 2 Precise Plan for parkway areas within the public right of way and building setbacks – such as the following:

- Low berming
- Low ground plane plantings
- Informal groupings of tall trees that allow visual access to commercial frontages.

While the project has multiple building uses and heights along its perimeter, landscape is the vehicle that will provide a visual consistency. Open branching, deciduous, informal canopy trees will be planted at an irregular spacing to match the tree canopy in the neighborhoods across the street and further down Del Mar Heights Road and High Bluff Drive. Tall, broad canopied Torrey Pine trees are identified in the Carmel Valley Community Plan as a signature tree, and Torrey Pines will be used as accent trees to match the existing trees at the corner of High Bluff Drive and those used across Del Mar Heights Road.

- 5.4.1 Planting at the perimeter shall be informal in character, with loose groupings of accent plants, low shrubs and groundcovers.
- 5.4.2 Trees shall be grouped and not at a regular spacing.
- 5.4.3 Openings between tree groupings will allow views into the interior, to signs and to key architectural features.






Figure. 5.4a Conceptual Perimeter Condition Site Section

# 5.5 PLAZAS

### Discussion

Plazas will provide for multiple uses and are places where residents, office employees and visitors can gather. As stated elsewhere, the plazas will allow for multiple uses and are spaces that function as "paseos". In addition, plazas may be located above subterranean parking or other structures. As such, most of the space in the plazas is hardscape for functions such as dining, seating, performances, and children's play areas. However, greenery will soften the spaces and provide "visual relief." The spaces will contain usable lawn, shrub beds and plants in containers. Shade trees and stately palms will provide shade. Shade will also be provided by canopies and umbrellas. Planting and hardscape design elements will help define the look and feel of paseos, private amentiy areas and recreation areas.

- 5.5-1 Plaza planting area shall be a minimum of 15% of the total plaza area.
- 5.5-2 Plants shall be provided at 0.02 points per square foot, based on the Plant Point Schedule, as referenced in the Carmel Valley Planned District Ordinance. Points for shrubs, groundcovers and vines can contribute to the point requirement, in addition to trees and palms.
- 5.5-3 At least one-half of the required planting points shall be achieved with trees and/or palm trees.
- 5.5-4 Given the limitations of available soil on structural podium environments, required planting areas and required points can be achieved for plantings in pots with a minimum inside diameter of 24 inches.



Figure. 5.5a Character Sketch of Plaza at One Paseo

#### 5.6 PRIVATE AMENITY OPEN SPACE

# Discussion

Private amenity open spaces, as defined in this section, refer to private open spaces serving multi-family residential uses and/or hotel use. These spaces will be intended for the recreation of the residents and hotel guests, and will have one or more functions, including the following: passive-use sitting; recreation; swimming/sunbathing; outdoor cooking and/or dining. Given that the spaces are usually atop structures, such as subterranean parking, most of the space is hardscape. Therefore, the amenity areas will rely on umbrellas and other architectural features for shading. Plants will typically be in free-standing containers. There can be on-structure planters.

- 5.6-1 In private amenity open spaces, planting area shall be a minimum of 5% of the total area of the private amenity open spaces.
- 5.6-2 Plants shall be provided at 0.02 points per square foot, based on the Plant Point Schedule, as referenced in the Carmel Valley Planned District Ordinance. Points for shrubs, groundcovers and vines can contribute to the point requirement, in addition to trees and palms.
- 5.6-3 Given the constraints of applications where there is limited soil depth onstructure, the required planting areas and required points can be achieved for plantings in pots that have a minimum inside diameter of 24 inches.
- 5.6-4 There is no requirement to achieve required planting points through the use of trees.

### 5.7 PRIVATE DRIVEWAYS

## Discussion

Private driveways are those vehicular areas of private ownership on the site that connect public rights of way to various points within the project. Like public streets, private driveways may have parallel or angled parking contiguous with the internal street. Private driveways are unlike typical vehicular use areas, as they are not physically integral to a surface parking lot.

# Policies and Objectives

5.7-1 The number of required private driveway trees for each private driveway frontage shall be calculated at the average rate of one tree for every 40 feet of private driveway frontage.



Figure. 5.7a Character Sketch of Main Street at One Paseo

- 5.7-2 The installed tree spacing may be varied to accommodate site conditions or design considerations. However, the number of trees required for each private driveway frontage shall be planted along the corresponding private driveway.
- 5.7-3 Trees will be planted between the curb and the internal street wall. Where site conditions do not allow the installation of the private driveway trees required by this section in the area between the curb and the pedestrian zone, trees may be located within 12 feet of the curb-line along that private driveway frontage.
- 5.7-4 Palm trees may be used to satisfy a maximum of 50% [one-half] of the requirement of this section. When used to satisfy the requirement of this section, at a minimum palms shall have a minimum average size of 10-feet of brown trunk height.
- 5.7-5 Private driveway trees shall be separated from improvements by the minimum distance shown in Table 142-04E of SDMC Chapter 14, Article 2, Division 4. Private driveway trees shall be selected and located so that at maturity they do not cause damage or conflict with overhead utility lines.

### 5.8 HARDSCAPE & SITE FURNISHINGS

# Discussion

Hardscape treatments and landscape furnishings will be used to reinforce pedestrian comfort, and support the activities/uses that occur in each. When combined with building architecture and plant material, these items help achieve the goal of making this place a comfortable environment and a place where you will want to return again and again. Hardscape treatments will include concrete or asphalt pavers, a variety of concrete finishes, and may include natural stone used as an accent in key areas. Natural gray concrete will be used in "back of house" areas not viewed by the public. Permeable pavement will be considered where appropriate and not in conflict with high pedestrian traffic. Landscape furnishings will include benches, litter receptacles, patio tables and chairs, bike racks, tree grates, decorative railings and bollards. Moveable tables and chairs will be used in the plaza to support surrounding restaurant uses, while benches and trees in tree grates or planting "cut-outs" will be the dominant furnishings used in streetscape situations with high-volume pedestrian traffic.

# Policies and Objectives

- 5.8-1 Create a pedestrian zone that has a rich paving finish and is populated with landscape furnishings.
- 5.8-2 Allow for liberal use of seating in a variety of functions.

### 5.9 IRRIGATION

## Discussion

All plantings will be irrigated efficiently by a network of irrigation systems that are designed under compliance of the City of San Diego Water Conservation Codes, which are in turn in compliance with the State of California AB 1881 water conservation laws. The systems will be controlled by automatic irrigation controllers that will be connected to weather-sensing equipment.

- 5.9-1 Plant material will be grouped according to Water Use Classifications of Landscape Species [WUCOLS] categories and be of similar water use and maintenance requirements.
- 5.9-2 All landscape areas shall be irrigated by automatic irrigation systems run by controllers that respond to local climatic conditions. These systems will also include flow sensing capability to monitor potential breakages to ensure that water is not wasted. Irrigation systems will be designed so that separate areas of maintenance responsibility are metered and controlled separately.
- 5.9-3 Irrigation equipment, including backflow preventers, booster pumps, and remote control valve boxes shall be located to minimize visual impact and shall be coordinated with the planting design.

## **5.10 MAINTENANCE**

# Discussion

A project to be considered successful should be kept in a clean and well-groomed state, consistent with the City of San Diego Landscape Regulations and Standards. The landscape areas shall be maintained free of debris and litter, and plant material will be maintained in a healthy growing condition, including interim planted areas.

- 5.10-1 All landscape areas shall be maintained either by the respective lot owner or the project owner's association.
- 5.10-2 A master association will control common areas.

# CHAPTER SIX

# PUBLIC FACILITIES, SERVICES AND SAFETY

PUBLIC FACILITIES FINANCING PLAN & FACILITIES BENEFIT ASSESSMENT

WATER SERVICE

SEWER SERVICE

STORM DRAINS

ELECTRICAL, GAS, TELEPHONE & CABLE TELEVISION

POLICE SERVICE

FIRE & EMERGENCY SERVICES

LIBRARY

PUBLIC SCHOOLS

PARK & RECREATION FACILITIES





# INTRODUCTION

The North City West Community Plan (later re-named as Carmel Valley) was approved by the City of San Diego in February 1975. Initially, the Public Facilities Financing Plan for Carmel Valley was divided into two areas; the northern portion located north of SR-56 and the southern portion located south of SR-56. The Fiscal Year 2009 Carmel Valley Public Facilities Financing Plan and Facilities Benefit Assessment (FBA) no longer splits the community.

An inventory of land uses contained in the currently adopted plan indicates that approximately 90% of residential, commercial, industrial and institutional acres within the community are developed. The Facilities Plan/FBA, developer funded projects and other financing mechanisms have provided Carmel Valley with needed public improvements in a timely manner. The quality and quantity of public facilities that are found within Carmel Valley (transportation, parks and recreation, police, fire, library, water and sewer) is far superor to most other communities in the City of San Diego. As described in this chapter, numerous significant public facilities are concentrated within the Town Center Precise Plan Area adjacent to the site.

One Paseo shall not burden existing public facilities and services within Carmel Valley. Future development within the precise plan amendment area will make identified infrastructure improvements prior to, or concurrent with, need. Public improvements are encouraged to reflect sustainable practices. Public improvements shall be sequenced in conformity with phasing plans. One Paseo shall make fair-share contributions to improve community and regional infrastructure.

# Goals

- Adequate improvements are currently available and/or will be provided to serve the mixed-use project;
- New development will not burden existing infrastructure; and
- Fair share contributions are made prior to building permit issuance.

# 6.1 PUBLIC FACILITIES FINANCING PLAN & FACILITIES BENEFIT ASSESSMENT

The primary objective of these financing mechanisms is to equitably spread costs consistent with the procedures specified in City Council Ordinance 0-15318, as adopted on August 25, 1980. Assessments are calculated and levied against each undeveloped or underdeveloped parcel based on the projected type and size of development. An FBA results in a lien being levied on each parcel of property located within an area of benefit. Liens are released after payment of the FBA fee, which is required in conjunction with building permits. The amount of the lien/ultimate fee will be re-assessed for the mixed-use project after an evaluation of the public facilities and infrastructure needs.

### 6.2 WATER SERVICE

A water study has been prepared for One Paseo to identify the on-site facilities required to provide domestic water and fire service to the site. The analysis determines potable water demands and recommends facility sizes for the on-site domestic water and fire systems required to serve buildout of the development.

The precise plan amendment area is located in the City's 470 Pressure Zone (PZ) which primarily serves the Carmel Valley area through pressure reducing facilities from the City's 610 North City Pressure Zone. The 470 PZ provides water service to the site from multiple sources. The primary sources are the 610/470 pressure reducing station at Del Mar Heights Road and El Camino Real, which supplies existing 470 PZ pipelines in both Del Mar Heights Road and El Camino Real, thereby providing redundant sources. In addition, the 610/470 pressure reducing station at Carmel Country Road and Townsgate Drive provides another source of 470 PZ water supply via Townsgate Drive to El Camino Real.

#### 6.3 SEWER SERVICE

One Paseo is located within the City of San Diego sewer service area. Future development will be served by a private on-site sewer collection system sized to convey peak flows in accordance with the Uniform Plumbing Code. Wastewater will drain by gravity to an existing 18-inch sewer main in El Camino Real (known as the El Camino Real Trunk Sewer). The sewage would be conveyed to the North City Wastewater Reclamation Plant (NCWRP) via a system of trunk and interceptor sewer and pumping stations. The NCWRP is the first large-scale water reclamation plant in the City's history with a treatment capacity of 30 million gallons per day.

A sewer study has been approved by the City of San Diego Water & Sewer Utility Department. The objective of the study is to evaluate if the existing downstream capacity is sized appropriately to accommodate the maximum buildout of the precise planning area. The study concludes that: 1) the existing El Camino Trunk Sewer can accommodate the ultimate projected flows, 2) existing facilities are sufficient to meet the project's projected wastewater needs in conformance with City standards and 3) no new off-site sewage infrastructure will be required.

#### 6.4 STORM DRAINS

Storm water runoff from the existing graded site outlets into the public storm drain system in El Camino Real. The public storm drain system in El Camino Real discharges into a regional detention basin, which is maintained by the Retention Basin Maintenance Association, of which the project is a member. That Association annually cleans and maintains the two existing detention basins that serve the San Diego Corporate Center. The detention basins were designed to mitigate the flows for a ten-year storm back to the pre-existing conditions as a requirement of the Coastal Commission at the time the Community Plan was first approved. Before leaving the site, storm flows will be treated to comply with the current regulations of the City of San Diego's Storm Water Standards Manual for water quality, and will be in accordance with the approved Water Quality Technical Report for the project. Best management practices will be incorporated to mitigate the pollutants of concern identified for the project, and will be maintained by the developer.

# 6.5 ELECTRICAL, GAS, TELEPHONE AND CABLE TELEVISION

Existing electrical infrastructure owned by San Diego Gas & Electric Company are immediately adjacent to the site in Del Mar Heights Road and El Camino Real. Adequate capacity exists to serve the proposed project. A highpressure gas main is located in Del Mar Heights Road. Adequate capacity exists to serve the proposed site. Existing underground telephone service in Del Mar Heights Road and El Camino Real is available from AT&T to serve the site. Time Warner Cable Television has existing underground facilities in El Camino Real to serve the site.

# 6.6 POLICE SERVICE

The City of San Diego has responsibility for providing service to the Carmel Valley area. The Northwestern Division Police Substation, located at 12952 El Camino Real, is approximately 1,200 feet south of the project. The San Diego Police Department's current facilities and staffing ratio of 1.5 sworn personnel per 1,000 residents is considered adequate to handle demand for police services. In 2009, the average Priority E (Emergency) response time to Carmel Valley was 6.8 minutes, which is lower than the average response time within the Northwest Division.

# 6.7 FIRE SERVICE AND EMERGENCY SERVICES

The City of San Diego has responsibility for providing fire protection to Carmel Valley. Fire station number 24 is located at 13077 Hartfield Street, which is 0.3 miles northeast of the precise plan amendment area. Equipment at this station includes one engine, one brush engine and one medic/rescue. Eight additional fire stations, located within an approximately 10-mile radius of the site, would be available to provide backup. The City's Fire- Rescue Department has Automatic Aid Agreements with the surrounding communities of Del Mar, Solana Beach and Rancho Santa Fe.

The estimated emergency response time from City Station 24 is 1.7 minutes, well within the City's accepted standard. No new fire facilities or improvements are considered necessary to provide service.

### 6.8 LIBRARY

Library services are provided by the City of San Diego. The Carmel Valley Branch Library is located approximately one-half mile east of the site at 3919 Townsgate Drive. The 13,000 square foot facility has adequate floor area to accommodate new residents and employees from One Paseo. Additional libraries in the vicinity are the County of San Diego branch libraries located in Del Mar and Rancho Santa Fe.

### 6.9 PUBLIC SCHOOLS

The amendment area is located within the jurisdiction of the Solana Beach School District and the San Dieguito Union High School District. The Solana Beach School District operates several elementary schools near the site including Carmel Creek Elementary School (K-4), Solana Highlands Elementary School (K-4) and Solana Beach Elementary School (5-6). All three of the elementary schools are located less than one-half mile from the site.

The San Dieguito Union High School District would provide educational services for students after elementary school. Carmel Valley Middle School, located at 3800 Mykonos Lane will be the school for 7th and 8th grade students. The school is approximately 0.2 miles east of the amendment area. Students from 9th-12th grade would attend Torrey Pines High School, located at 3710 Del Mar Heights Road. The school is approximately one-half mile east of the site.

California Senate Bill 50, which was approved in 1998, authorizes the collection of developer fees for the construction of school facilities. The legislation establishes a maximum cap on the amount of fees. The payment of developer fees collected pursuant to SB 50 are "deemed to be full and complete mitigation" for impacts related to providing adequate school facilities.

Private pre-school and day care facilities are located in the Del Mar Highlands Town Center on the east side of El Camino Real.

### 6.10 PARK AND RECREATION FACILITIES

The Recreational Element of the General Plan recommends a minimum of 2.8 acres of population-based park land per 1,000 residents. This standard results in Neighborhood Parks of 3-13 acre, serving a population of 5,000 within an approximately 1 mile radius, and Community Parks of a minimum of 13 acres, serving a population of 25,000. Recreational guidelines contained in the General Plan also recommend a minimum 17,000 square-foot recreation center for every 25,000 residents or within 3 miles, whichever is less, and a community swimming pool complex for every 50,000 residents, or within 6 miles, whichever is less.

The City of San Diego operates 13 populationbased parks within a 1.5-mile radius of the precise plan amendment area. The two closest neighborhood parks to the project are the 12-acre Solana Highlands Park located on Long Run Drive (approximately 0.2 miles north of the site) and the 12-acre Carmel Creek Park located at the corner of Carmel Creek Road and McGuire Drive (approximately 0.5 miles east of the site). A portion of both parks is subject to a joint use agreement with the Solana Beach School District. The Carmel Valley Recreation Center is located at 3977 Townsgate Drive, less than 0.2 miles southeast of the amendment area. This 18.7-acre community recreation center has approximately 13 useable acres which are devoted to a wide variety of recreational amenities, including a recreation center and swimming pool.

Future development within the precise plan amendment area will be required to pay a Facility Benefit Assessment fee which will be used to satisfy the project's population-based park requirements

# CHAPTER SEVEN

### IMPLEMENTATION

CEQA COMPLIANCE

PHASING

ZONING

STREET ACTIVATING USES

SITE DEVELOPMENT PERMIT & VESTING TENTATIVE MAP

OTHER DEVELOPMENT PERMITS

REVIEW PROCESS FOR SUBSEQUENT PROJECTS

DENSITY TRANSFERS





#### INTRODUCTION

This chapter provides a description of the planning, regulatory, and environmental review process for proposed developments within the precise plan amendment area. One Paseo will likely be developed in several phases, given the scope and nature of the project.

One Paseo includes a request for City acceptance of the following land use and zoning changes for the entire site:

- General Plan Amendment (GPA) to modify the land use designation from "Employment Center" to "Multiple Use"
- Carmel Valley Community Plan/Employment Center Unit 2 Precise Plan Amendments (CPA/SPA) to change the land use designation from "Employment Center to "Community Village"
- One Paseo Precise Plan Amendment
- Carmel Valley Planned District Ordinance (CVPD) rezoning to create the CVPD-MC (Mixed Use Zone)
- CVPD rezoning of the site from CVPD-EC to CVPD-MC

Approval of these broad-based planning and zoning actions collectively establishes a regulatory framework for implementing more specific phased development projects.

The initial project submittal also includes a number of discretionary permits including, but not limited to, a site development permit for the first phase and a vesting tentative map which proposes to subdivide the property.

In accordance with the Land Development Code, the initial project submittal for One Paseo is a Process Five decision which requires that City Council hold's a public hearing and act as the final decision-maker. Before the City Council action, the Planning Commission shall review and provide recommendations.

The initial planning and permit approvals for One Paseo defines the mix of land uses, maximum allowable development intensity, regulatory and design standards, lot configuration, development phasing, circulation and infrastructure requirements. "Subsequent project" submittals for later phases will be reviewed in accordance with the procedures established by this precise plan amendment.

#### 7.1 CEQA COMPLIANCE

The City of San Diego is considered the lead agency under the California Environmental Quality Act (CEQA) because it has the principal responsibility for approving the proposed project. A Final Environmental Impact Report (FEIR) analyzing the precise plan amendment and other concurrent actions has been prepared in accordance with CEQA. The FEIR (SCH No. 2010051073) evaluates the land use plan, circulation and infrastructure improvements associated with implementing the proposed project. Prior to approval, the City Council will be required to certify the final environmental document.

The Public Resources Code, Section 21081.6 requires public agencies adopt a reporting or monitoring program to ensure that mitigation measures adopted pursuant to the California Environmental Quality Act are implemented.

Subsequent projects which are consistent with the FEIR (including the mitigation, monitoring and reporting program) will not require any additional environmental documentation.

#### 7.2 PHASING

The proposed mixed-use project will likely require that the project be phased over several years. It is highly possible that market conditions may require that the timing and scope of development change. Phasing shall be established with the vesting tentative map. Development may proceed with approval of construction documents in larger or smaller increments, or out of phase. Development shall proceed consistent with the Traffic Impact Analysis that is included in the FEIR, the Mitigation, Monitoring and Reporting Program, the approved conditions of the Site Development Permit, Vesting Tentative Map, other permits/approvals or as approved for modification by City Staff.

#### 7.3 ZONING

The City of San Diego Land Development Code and the Carmel Valley Planned District Ordinance do not currently include a zone which provides regulations for the specific requirements of mixed-use. As part of the initial project submittal, a new zone is being established within the Carmel Valley Planned District Ordinance (PDO). The CVPD-MC (Mixed-use Center) zone provides use and regulatory standards for all development within the One Paseo Precise Plan Amendment area. As with other zones in the Carmel Valley Planned District Ordinance, the CVPD-MC zone will take precedent over the citywide Land Development Code (Chapters 11-14), in the event of any conflicts.

#### 7.4 STREET ACTIVATING USES

The CVPD-MC zone implements the use regulations of one of the CC (Commercial-Community) zones found in Chapter 13 of the City's Land Development Code. The purpose of the CC 5-5 zones is to accommodate communityserving commercial services, retail uses, and limited industrial use in a pedestrian-friendly pattern. Specific uses are defined as either permitted with limitations, subject to approval of a Conditional Use Permit or Neighborhood Development Permit or not permitted.

To promote mixed-use, the Precise Plan Amendment and the CVPD-MC zone require "street activating uses" on the ground level or structures within designated areas. Street Activating Uses are generally considered to be open to the public, and include shops, restaurants, lobbies and other service activities that move goods and people in and out of buildings. A complete list of "street activating uses" is found in the Carmel Valley Planned District Ordinance.

## 7.5 SITE DEVELOPMENT PERMIT AND VESTING TENTATIVE MAP

The Site Development Permit (SDP) and Vesting Tentative Map (VTM), provided as part of the initial submittal, include the entirety of the precise planning area. In recognition that the project would be phased, detailed architecture plans were only provided for the first increment of development (except for the cinema). Subsequent projects (those without detailed architectural or landscape plans included as part of the initial submittal) will require additional review. The review process for "Subsequent Projects" is described later in this chapter.

The project's Vesting Tentative Map serves to reconfigure the existing parcels to accommodate the proposed mixed-use project. The VTM also reserves the opportunity to further subdivide selected parcels for condominium use. Project proponents may file a single final map or a series of phased final maps.

#### 7.6 OTHER DEVELOPMENT PERMITS/ APPROVALS

The initial project submittal included a Neighborhood Development Permit to allow the limited use of tandem commercial parking and a Conditional Use Permit for a cinema.

Other actions, which are part of the first increment of development, include a street vacation for Del Mar Heights Place and an easement vacation for a water line.

After the initial submittal, the requirement for discretionary permits or other city approvals will be defined in conjunction with future projects.

## 7.7 REVIEW PROCESS FOR SUBSEQUENT PROJECTS

Detailed architectural and landscape plans are required with each increment of development. The procedure for "Subsequent Projects" (those projects which did not provide full architectural and landscape plans with the initial project submittal) are described in the following section.

Subsequent projects that conform with previously approved policy and regulatory standards will be reviewed through the Substantial Conformance Review (SCR)-Process 2. The goal of SCR is to determine if a proposed project is consistent with a previously approved PDP permit. SCR is an evaluation if a project conforms to approved exhibits, permit conditions and environmental documentation. All submittals for subsequent projects shall identify uses, proposed square footage, number of residential units and proposed average daily trips.

The following planning documents, development regulations, guidelines and approval conditions shall be used by City staff to determine if a subsequent development can be determined to be conforming:

- One Paseo Land Use Plan
- Land Use Summary Table
- CVPD-MC Zoning Standards
- Precise Plan Design Guidelines
- Conditions of Approval for the Site Development Permit, Vesting Tentative Map or other discretionary actions
- Traffic Impact Analysis
- Shared Parking Plan

- Final Environmental Impact Report
- Mitigation, Monitoring and Reporting Program.

A subsequent project that meets or exceeds the above-referenced requirements shall be considered by City staff to substantially conform to the initial project approvals.

Subsequent project submittals shall be subject to the SCR-Process 2 which requires:

- Mailed Public Notice
- Referral to and review by the Carmel Valley
  Planning Group
- The decision of the City staff may be appealed to the Planning Commission.

A subsequent project that is determined to be non-conforming and not eligible for SCR will be required to obtain discretionary approvals consistent with requirements established by the City Land Development Code.

#### 7.8 DENSITY TRANSFERS

Project refinements may be required in the future because of market conditions or community needs. This Precise Plan provides for the ability to transfer development intensities to allow a flexible response to potentially changing market conditions. The Land Use Summary in Chapter 2 establishes the maximum allowable development intensities.

Transfer of retail/commercial, office commercial or other non-residential square footage shall be allowed provided the transfer does not result in any block receiving more than 15% of the maximum square footage identified in the land use table. The areas which receive additional development for which density is being reduced shall be identified.

The Precise Plan provides for a maximum development of 608 dwelling units. Pursuant to Municipal Code Section 143.0410 (b) (1), the permitted number of dwelling units or gross floor area is based on the entire premises (the precise plan area) and may be distributed without regard to lot boundaries. The transfer of up to 10% of the dwelling units from one block to another may be permitted where residential use is allowed

An applicant can submit a request for density transfer by a letter to the Director of Development Services. The letter shall identify the affected areas, provide supporting reasons for the transfer and document the change(s) will be consistent with the Precise Plan and Final EIR.

A proposed density transfer may be approved through the Substantial Conformance Review Process 2, if the changes comply with the Precise Plan and do not exceed the overall project density limits. An Amendment to the Precise Plan would be required for a proposal that expands beyond the development intensity limits for the overall site or expands the geographic boundaries of the Precise Plan Amendment Area.

# CHAPTER EIGHT

## APPENDIX

PLANT LIST

#### 8.1 PLANT LIST

Botanical Name	Common Name	Ht. / Spread	Water Use
BOTANICAL ACCENTS Aloe bainsii Butia capitata Dracena draco Erythrina coralloides Tecoma stans	King Palm Pindo Palm Dragon Tree Naked Coral Tree Yellow Bells	30'- 40' x 15' 15'- 25' x 12' 10'- 20' x 15'- 20' 25'- 40' x 25'- 35' 12'- 20' x 12'- 20'	Moderate Moderate Low Low Low
FLOWERING ENTRY ACCENT TRE Cercis canadensis 'Forest Pansy' Lagerstroemia cultivars Spathodea campanulata Tabebuia impetiginosa	EES Forest Pansy Redbud Crape Myrtle African Tulip Tree Pink Trumpet Tree	20'- 25' x 20'- 25' 20'- 30' x 15'- 25' 30'- 40' x 20'- 25' 25'- 30' x 20'- 25'	Moderate Low Moderate Moderate
PRIVATE DRIVES - CANOPY TREES Arbutus 'Marina' Jacaranda mimosifolia Pistachia chinensis Ulmus parvifolia	S IN 5' MIN. PARKWAYS Marina Madrone Jacaranda Chinese Pistache Chinese Evergreen Elm	25'- 35' x 15'- 30' 30'- 40' x 35'- 40' 30'- 40' x 35'- 40' 40'- 60' x 50'- 70'	Moderate Moderate Moderate Moderate
PRIVATE DRIVES - STREET & CAN Phoenix dactylifera 'Medjool' Washingtonia robusta	OPY ACCENTS Medjool Date Palm Mexican Fan Palm	40'- 50' x 25' 80' x 16'	Low Low
MARKET STREET - PRIVATE DRIVE Koelreuteria bipinnata Tipuana tipu Ulmus parvifolia	CANOPY TREES Chinese Flame Tree Tipu Tree Chinese Evergreen Elm	35'- 40' x 35'- 40' 40'- 60' x 50'- 70' 35'- 40' x 435- 40'	Moderate Moderate Moderate
MAIN STREET - PRIVATE DRIVE ID Koelreuteria bipinnata Lagerstroemia x fauriei Magnolia grandiflora Pyrus calleryana 'Aristocrat'	ENTITY TREES Chinese Flame Tree Japanese Crape Myrtle Southern Magnolia Aristocrat Pear	35'- 40' x 35'- 40' 20'- 30' x 15'- 25' 30'- 50' x 20'- 30' 25'- 30' x 25'- 30'	Moderate Low Moderate Moderate

Botanical Name	Common Name	Ht. / Spread	Water Use
PEDESTRIAN PATHWAY Arbutus 'Marina' Butia capitata Erythrina coralloides Phoenix dactylifera 'Medjool' Roystonea regina	Marina Madrone Pindo Palm Naked Coral Tree Medjool Date Palm Royal Palm	25'- 35' x 15'- 30' 15'- 25' x 12' 25'- 40' x 25'- 35' 40'- 50' x 25' 30'- 40' x 20'	Moderate Moderate Low Low (Info not available)
INTERNAL ACCENT TREES Brahea species Cercis canadensis 'Forest Pansy' Dalbergia sissoo Elaeocarpus decepiens Lagerstroemia x fauriei Spathodea campanulata	Mexican Blue/Guadalupe Palm Forest Pansy Redbud Indian Rosewood Japanese Blueberry Tree Crape Myrtle African Tulip Tree	20'- 30' x 12' 20'- 25' x 20'- 25' 30'- 40' x 20'- 25' 15'- 20' x 15'- 20' 20'- 30' x 15'- 25' 30'- 40' x 20'- 25'	Low Moderate Low Moderate Low Moderate
INFORMAL STREET TREES Arbutus 'Marina' Koelreuteria bipinnata Pistachia chinensis Platanus racemosa	Marina Madrone Chinese Flame Tree Chinese Pistache California Sycamore	25'- 35' x 15'- 30' 35'- 40' x 35'- 40' 30'- 40' x 35'- 40 50'- 60' x 30'- 40'	Moderate Moderate Moderate Moderate
COMMUNITY ACCENT TREES Pinus torreyana Platanus racemosa	Torrey Pine California Sycamore	50'- 60' x 40'- 50' 50'- 60' x 30'- 40	Low Moderate
SCREEN & BUFFER TREES AND T Arbutus 'Marina' Bambusa spp. Dalbergia sissoo Feijoa sellowiana	IMBER BAMBOO Marina Madrone Timber Bamboo Indian Rosewood Pineapple Guava	25'- 35' x 15'- 30' 25'- 50' X 10'- 20' 30'- 40' x 20'- 25' 15'- 20' x 15'- 20'	Moderate Moderate Moderate Low
INTERIM PARKING CANOPY TREE Tipuana tipu Ulmus parvifolia	Tipu Tree Chinese Evergreen Elm	40'- 60' x 50'- 70' 35'- 40' x 435- 40'	Moderate Moderate

#### 8.1 PLANT LIST CONTINUED

Botanical Name	Common Name	Ht. / Spread	Water Use
TURF Paspalum spp.	Seashore Paspalum Sod	-	Moderate
PERIMETER SHRUBS			
- Taller Arbutus unedo 'Compacta' Bougainvillea spp. Callistemon spp. Phormium tenax hybrids Pittosporum tenuifolium hybrids Rhaphiolepsis ssp. - Shorter	Dwarf Strawberry Tree Bougainvillea (shrub form) Bottlebrush New Zealand Flax Hybrid Kohuhu Yeddo/India Hawthorn	8' x 8' 4'- 6' x 8'- 12' 3'- 12' x 3'- 8' 3'- 6' x 3'- 6' 4'- 20' x 4' - 8' 3'- 5' x 3' 5'	Low Low Low Low Moderate Moderate
Abelia prostrata Ceanothus cultivars Coleonema pulchrum 'Compacta' Cotoneaster 'Lowfast' Hemerocallis spp. Lantana spp. Lomandra longofolia Senecio spp. Trachelospermum spp.	Dwarf Abelia Carmel Creeper Dwr. Pink Breath of Heaven Lowfast Cotoneaster Daylily Lantana Dwarf Mat Rush Senecio Star Jasmine	3' x 5' 3' - 5' x 5' - 12' 3' x 4' 2' x 8' 2' - 3' x 2' - 3' 3' - 4' x 4' - 8' 3' x 3' 2' x 3' - 5' 2' x 3' - 5'	Moderate Low Moderate Moderate Low Moderate Low Moderate

Botanical Name	Common Name	Ht. / Spread	Water Use
CORE AREA PLANTINGS			
- Taller Bambusa spp. Chondropetalum tectorum Duranta repens hybrids Phormium tenax hybrids Pittosporum tenuifolium hybrids Rhaphiolepsis ssp.	Timber Bamboo Cape Rush Sky Flower New Zealand Flax Hybrid Kohuhu Yeddo/India Hawthorn	25'- 50' X 10'- 20' 4' x 5' 2'- 6' x 2'- 5' 3'- 6' x 3'- 6' 4'- 20' x 4' - 8' 3'- 5' x 3' 5'	Moderate Moderate Moderate Low Moderate Moderate
- Shorter Annual / Perennial color accents Agapanthus africanus hyrbrids Aloe spp. Dietes spp. Euonymus microphylla japonica Liriope spp. Lomandra longofolia Rosa spp. Strelitzia reginae Trachelospermum spp. - Vines	seasonal/to be determined Lily of the Nile Aloe Fortnight Lily Box Leaf Euonymus Lily Turf Dwarf Mat Rush Shrub Rose Bird of Paradise Star Jasmine	$\begin{array}{c} 1-3' \times 1' \ 3' \\ 2'-4' \times 2'-4' \\ 2'-5' \times 2'-5' \\ 3'-4' \times 3'-4' \\ 2' \times 3' \\ 2'-3' \times 3' \\ 3' \times 3' \\ 2'-4' \times 3' \ 4' \\ 4' \times 3'-5' \\ 2' \times 3'-5' \end{array}$	High Moderate Low Moderate Moderate Moderate Moderate Moderate Moderate
Distictis spp. Ficus pumila Parthenocissus Ttricuspidata	Trumpet Vine Creeping Fig Boston Ivy	-	Moderate Moderate Moderate